

# Welcome to the **Mediterranean Route!**

FROM ANDALUSIA TO CYPRUS: 7,500 KILOMETRES OF CYCLING THROUGH WORLD FAMOUS DESTINATIONS, WILD NATURE & HIDDEN BEACHES

www.eurovelo8.com

# Welcome to

# EuroVelo 8 Mediterranean Route!

AQUILEIA, FRIULI VENEZIA GIULIA, ITALY

GACKA RIVER, CROATIA





# Dear cyclists,

# FOREWORD

Discovering Europe on a bicycle – the Mediterranean Route makes it possible! It runs from the beaches in Andalusia to the beautiful island of Cyprus, and on its way links Spain, France, Italy, Slovenia, Croatia, Montenegro, Albania, Greece, Turkey and Cyprus. This handy guide will point the way!

Within the framework of the EU-funded "MEDCYCLETOUR" project, the Mediterranean Route is being transformed into a top tourism product. By the end of the project, a good portion of the route will be signposted along the Mediterranean Sea. You will be able to cycle most of it simply following the EuroVelo 8 symbol!

This guide is also a result of the European cooperation along the Mediterranean Route. We have broken up the 7,500 kilometres into 15 sections and put together cycle-friendly accommodations, bike stations, tourist information and sightseeing attractions – the basic package for an unforgettable cycle touring holiday.

All the information you need for your journey can be found via the transnational website – www.eurovelo8.com. You have decided to tackle a section? Or you would like to ride the whole route? Further information and maps, up-to-date event tips along the route and several day packages can also be found on the website.

We wish you a lot of fun reading this guide and hope we are able to inspire you to go on a journey with a sea view. Discover Europe on two wheels!

The publisher





# Table of Contents

Eur	oVelo 8 – Mediterranean Route Map	02								
For	eword	03								
Enj	bying Europe	06								
JC	OURNEY IN TIME	07								
JC	OURNEY THROUGH CULTURE	07								
JC	OURNEY ENJOYING GOOD FOOD	08								
JOURNEY THROUGH NATURAL MARVELS										
Foll	10									
One	14									
Сус	16									
Events along the Mediterranean Route										
Mini dictionary										
Eur	28									
ST/	AGES									
01	From Cádiz to Elche	30								
02	From Elche to Barcelona	34								
03	From Barcelona to Béziers	38								
04	From Béziers to Nice	42								
05	From Nice to Turin	46								
06	From Turin to Venice	50								
07	From Venice to Rijeka	54								
80	From Rijeka to Zadar	58								
09	From Zadar to Dubrovnik	62								
10	From Dubrovnik to Durrës, via Kotor	66								
11	From Durrës to Igoumenitsa	70								
12	From Igoumenitsa to Patras	74								
13	From Patras to Athens	78								
14	A tour of Izmir	82								

15 A tour around Cyprus

86



# JOURNEY IN TIME

Embedded in the landscapes, the Mediterranean's inviting cultural history is perfect for a tour of discovery. Lining the route are no fewer than 23 UNESCO World Heritage sites – from the Alhambra de Granada to the Fortifications of Vauban in France, from the town of Mwantua/Ferrara to the Roman archaeological area and Basilica of Aquileia in Italy, from Croatia's sites such as the Euphrasius Basilica in Poreč, Diocletian Palace in Split, historical core of Trogir and Dubrovnik Old Town to the Neolithic settlement of Choirokoitia in Cyprus. Romans and Moors, architects of all periods and styles have all left their mark on the shores of the Mediterranean Sea. Mighty fortresses, magnificent churches and cathe-

drals and historical villages, towns and cities all look to the sea and give one an idea of what life was like in past centuries and in the various civilizations that succeeded each other all around the Mediterranean Sea, from the Etruscans to the Romans, from the Moors to the Spanish Empire, all leading today to the European Union.

Let history come alive!



The countries along the Mediterranean Sea all share something in common: a Mediterranean feeling unites countries as far away from each other as Spain, Croatia and Cyprus. Along the route, cycle tourists will discover all kinds of cultural highlights, immerse themselves in European history and savor regional delicacies. They will also marvel at the unique natural heritage bordering the Mediterranean Sea.

From the southernmost tip of the Iberian Peninsula to an island at the crossroad of three continents. A tour along the Mediterranean Route takes in the diversity of the Mediterranean's landscapes. In places, the route leaves the seashore when crossing northern Italy West to East in the Po river valley, but it goes back to the sea along the Adriatic coast near Venice. The Mediterranean spirit is palpable in every historical village and hill.



# JOURNEY THROUGH CULTURE

The Mediterranean Sea and the regions that surround it are a gallery and studio at one and the same time. Numerous works of art bear witness to the differing eras; prestigious art museums are ideal for a stroll in between paintings, objects and installations; while churches and historical buildings show proudly their original architectures. For poets and thinkers, composers and columnists, the Mediterranean Sea and the surrounding areas have always been an in-

exhaustible source of inspiration; numerous sagas, songs and legends are associtated with the seaside landscape and are handed down from generation to generation. How about some examples? There's for instance the Côte d'Azur in France, renowned for its splendor and its 'Belle Époque' architecture, the Egyptian Museum in Turin and the Fortress castle of Patras in Greece.

Let your fantasy run free among the Mediterranean marvels!

# JOURNEY ENJOYING GOOD FOOD

From culture to gastronomy; a cycle tour will quickly become an experience for gourmets. There are as many differences between the culinary specialties that you can find along the Mediterranean Sea as between the people and cultures. How about delicious tapas with gazpacho at a Spanish terrace, a Greek moussaka or fresh fish from one of the many coastal fishermen villages? And you cannot miss the finest cheeses of Mantua, Parmigiano Reggiano and Grana Padano. A lovely glass



all the second

of wine is also naturally a must - lining the Mediterranean Sea are many wine growing regions like Piedmont, Friuli Venezia Giulia, Slovenia and Kvarner - perfect to combine with truffles and olives in Piedmont and Istria. Croatia's Pelješac peninsula offers a selection of white and red wines of extraordinary quality such as dingač and postup, while the town of Ston is famous for its oysters. Settle down to some nice food and refuel for the next stage!

# Just enjoy!

# JOURNEY THROUGH NATURAL MARVELS

The Mediterranean Sea is home to numerous incredible natural places, and the best way to explore them is by bike. The southernmost tip of Iberia in Spain marks the point at which the Mediterranean meets the Atlantic. In France, cycle through the lavender fields of Provence, a haven of colour, smells and feeling. In Italy, you will meet a small corner of paradise and biodiversity at the best Italian birdwatching area at Foce Isonzo-Cona Island. You can cycle in the national parks, such as Krka National Park and Vrana Lake Nature Park in Croatia, the Natural Park of Mincio in Italy and the Skocjan Caves



Regional Park in Slovenia, with the largest discovered underground chamber in Europe and one of the largest in the world. Slovenia also features ancient salt works which are home to 150 bird species, making it a heaven for ornithologists. And if you are still ready for more water, do not miss the Blue Eye water spring and Albania and its clear blue water, nor the large freshwater Lake Skadar between Montenegro and Albania.

Let the Mediterranean region's diversity amaze you!





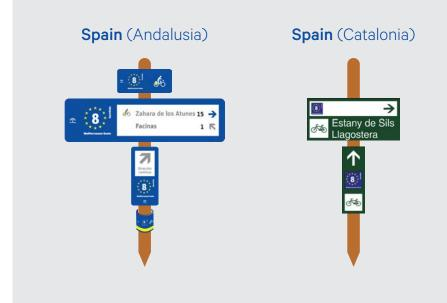


# **Follow** the EuroVelo 8 ...

The Mediterranean unites the south of Europe. While the sea extends uninterrupted from Spain to Cyprus, on land there are still administrative borders. Therefore, the signing of the Mediterranean Route differs from country to country or from federal state to federal state respectively.

As part of the project, the route is being signed in the project partners' regions, using the EuroVelo 8 route information panel as an easily recognisable common element. The logo is often incorporated within the existing signage of the respective country, but in some locations new signs are installed.





Spain (Valencia)

Museros

Aboraia 4 Sagunt 22

23 Sagunt

France

16

->

of a a constant of a constant

TARASCON

MAS BLANC DES A.

Italy







ALENCIA, SPAIN



ANCE

# EuroVelo 8 route information panel

The basic route information panel for EuroVelo 8 features the Council of Europe blue background and yellow stars with the route number. Additional variants include the route name and EuroVelo or EuroVelo.com wording. There is also a frame variant that can integrate national route branding.



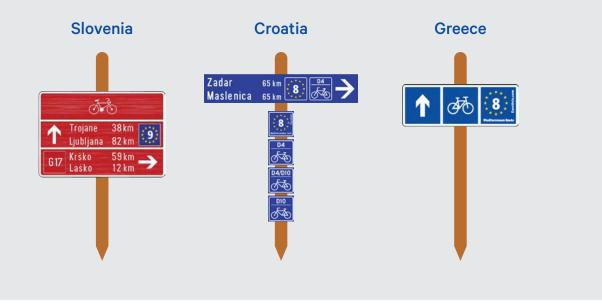




CROATIA



ZMIR, TURKEY



# Turkey (Izmir)



# One click on to the route

The Mediterranean Route at a glance: the www.eurovelo8.com website presents all the tourist highlights between the southernmost tip of the Iberian Peninsula to the beautiful island of Cyprus. It also provides an overview of the services along the way.

By clicking "Countries", the website will provide you with links to detailed national and regional information:

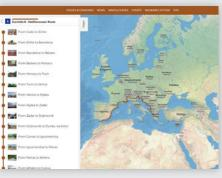
- Spain: Conbici / Pirinexus
- France: Vélo & Territoires / La Méditerranée à vélo /
  France Vélo Tourisme / Alpes-Maritimes
- Italy: FIAB / Terre di Mantova / Oltrepo Mantovano / TurismoFVG
- Slovenia: Slovenian Cycling Network

- Croatia: Croatian National Tourist Board
- Montenegro: Montenegro Tourism
- Albania: GO2 Albania
- **Greece:** Cities for Cycling / Regional Development Fund, Region of Western Greece
- Cyprus: Visit Cyprus

# COUNTRIES



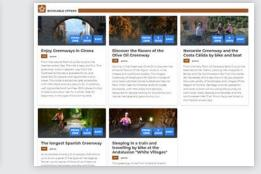
## STAGES



# SIGHTS AND ATTRACTIONS



#### SERVICES




The website is the first cross-border platform for the whole Mediterranean Route. The site includes information about each section as well as selected ideas for tourists. It uncovers highlights along the way like natural and cultural sites of interest, museums and ports as well as culinary specialties.

All the regional websites are full of information about accommodation, restaurants and excursions. Interested? Several day packages can be booked in the **"Bookable offers"** section. You'd prefer to go alone? A whole series of route guides is also listed under **"Maps & Guides"**. By clicking **"Events"**, you will find an overview of all the events organised along the route.

All the information on the website is available in three languages: **English**, **French**, **German** | www.eurovelo8.com, fr.eurovelo8.com, de.eurovelo8.com.









ROGIR, CROATIA

# **Cycling safety** Country rules & general recommendations

When cycling long-distance, safety is a priority. The cycling conditions can differ from one country to another, and you should always be careful when riding your bike. But the regulations can also vary between countries. In this section, you can find some advice for a worry free cycling holiday and a list of country-specific rules regarding cycling!

# REMEMBER!

- Travel on the correct side of the road, about 1 meter from the sidewalk and parked cars.
- Be careful of doors that open suddenly and children who can appear between two vehicles.

and that of other users. To ride safely, make sure you have a bike in good condition with all the right equipment, and check follow the basic traffic rules in the country where you are travelling. Do not

• Keep a safe distance of at least 1 meter from other vehicles.

forget to check your front and rear brakes before going on your trip!

- At an intersection, never position yourself alongside a truck or bus, outside of the driver's field of vision. Make yourself seen by going in front of other vehicles.
- Make a hand signal when you turn.
- In case of a bend in the road, keep to the edge because cars do not see you until the last moment.
- In case of bad weather, increase your safety distances and be careful when a vehicle overtakes you.
- Do not use headphones or a mobile phone (except in handsfree mode) when cycling.

# **COUNTRY RULES**

	Spain 🗖	France	Italy	Slovenia 💼	Croatia 💶	Greece 🔚	Cyprus 🥑
Helmet	Required only on interurban roads and for children under 16	Required only for children under 12	Recommended	Required only for children under 14	Required only for children under 16	Recommended	
Reflecting elements and lights	Front and tail light, wheel and pedal reflectors	Front and tail light, wheel and pedal reflectors	Front and tail light, wheel and pedal reflectors	Front and tail light, wheel and pedal reflectors	Front and tail light, wheel and pedal reflectors		Front and tail light, wheel and pedal reflectors
Retroreflec- tive vest	Required only at night	Required only at night and outside urban areas	Required only at night outside urban areas and inside tunnels		Required only at night	Required only at night	
Ringing a bell	Required	Required	Required	Required	Required		Required
Occupation of the road	Under safe conditions, groups can circulate in 2 columns		Outside of urban areas, cyclists must circulate in a single row	Children under 14 must be accompanied by an adult on roads	Cyclists must circulate in a single row		3 cyclists in a row. If more, move in pairs one behind the other
Adapted child seat	Required for children under 7	Required for children under 5	Required for children under 9		Required for children under 8		
	and the second second		and and	1			Photo: Andreas Lacovou

# The Mediterranean Summer

The Mediterranean Sea as a stage and backdrop

two wheels expect along the

A colourful choice of events including

town festivals, culinary celebrations,

cycle touring days and cultural events -

attractive suggestions for excursions and

Mediterranean coast?

short rides.



MANTUA, ITALY

**BIKE DAY OF MÁLAGA** 

SPAIN

# What can holidaymakers on

In Andalusia, experience the Bike Day of Malaga, a **sportive and festive event** in which to enjoy cycling through the city in the company of thousands of cyclists. It is one of the sportive events with the greatest citizen participation! The Bike Day of Malaga is celebrated in **September** and coincides with the European Mobility Week. The Bike Day is a participative, non-competitive event, consisting of a **12 km bike ride**. Its aim is to promote the use of bicycles in the city as a physical activity and a non-polluting means of transport.

AUCLUSE, FRANCE







# SPAIN

# **PIRINEXUS NON STOP CHALLENGE**

The aim is to complete the **340 km** non-stop challenge alone within a **maximum time of 18 hours**, arriving in Girona before midnight. The route is divided into five checkpoints with a set time limit and takes in **all types of terrain**. All bikes are allowed, although probably the most appropriate ones are gravel or cycle-cross bikes. More information at **www.thepirinexuschallenge.com**.

ITALY

# BAM! (BICYCLE ADVENTURES MEETING)

During **May**, the city of Mantova hosts BAM!, the annual European gathering of bicycle travelers. BAM! attracts enthusiasts from all over Italy and abroad: a gathering to **meet friends, share stories, plan trips and above all have fun** (in the saddle or not)! There are usually **three days** of music, meetings with great travellers, writers, artists and professionals, always without any formality or barrier. Get ready to pitch your tent and share the road to get there!



ANDALUSIA, SPAIN



\_AKE SKADAR, VIRPAZAR, MONTENEGRO



STRUNJAN TUNNEL, SLOVENIA



IZMIR, TURKEY

# SLOVENIA ISTRIAN CYCLING MARATHON

Slovenian Istria with its mild Mediterranean climate provides excellent conditions for **cycling until late autumn**. In October, when the cycling season elsewhere is almost finished, on the coast it is – quite on the contrary – still warm and cosy, enabling a unique cycling experience! You can choose between **three different routes**, therefore, the event is suitable for all levels of recreational cyclists. Part of the event takes place directly on the EuroVelo 8 route. More information at **www.istrski-kolesarskimaraton.si/en/marathon**.



# GREECE HELLENIC CYCLING TOURNAMENT

Organised each year **across multiple Greek cities**, this event promotes the use of bicycle as an alternative means of transport to improve quality of life and protect the environment. The goal is to **raise awareness** in the local community and activate on issues related to health promotion, school education and road safety. The general theme varies slightly each year but everyone is welcome to **claim the streets during this cycling tour** regardless of their age, occupation and background.

# TURKEY

# AZ BILINEN ANTIK KENTLER TURU

The "Less Known Antique Cities Bicycle Tour" aims to visit the ancient cities of Izmir and its surrounding areas, with bicycles and tents, to see the historical and cultural heritage of the region. Cyclists experience local values and places. A key objective is also to raise awareness and sensitivity about cycling. This event is held between **20-24 April** since 2012. The itinerary goes through Panaztepe, Phokai, Mordoğan, Balıklıova, Erythrai, Klazomenai, Bademler ancient sites all of which are on the İzmir section of EuroVelo 8.



# CYPRUS CYPRUS SUNSHINE CUP

The largest mountain bike race event in Cyprus and one of the most famous and prestigious Mountain Bike Series in the UCI Calendar. Taking place yearly in **February/March**, the Cyprus Sunshine Cup **"Afxentia"** Stage Race offers top bikers the opportunity to gain points in the UCI category. **"The Challenge"** allows non-UCI riders and passionate amateur mountain bikers to compete in the first three stages of "Afxentia" Stage Race and get ranked into their own category with a General Classification at the end. The **three stages** of the race take place in Lefkara, Lythrodontas and Mantra tou Kampiou. More information at **www.activatecyprus.com**.



# CROATIA CYCLE EVENTS IN CROATIA

Croatia offers plenty of cycle events along its more than 1000 km long route: from traditional **Parenzana recreational marathon** held every September in Istria, to **MTB Učka Mountain Climb** taking place in June in Kvarner region to **Barkanijada cycle event** in Lika region. The traditional event **Od Branimira do Branimira** held at the beginning of April in Zadar Region as well as **MTB Marathon Vrana lake**, **Spring Bike Ride** in Šibenik region, challenging **Biokovo Bike Uphill** in Split region and traditional **Konavle 100 km** cycling race taking place in Dubrovnik region are also worth attending.



# Where bikes become vélos or bicicletas...

The Mediterranean Route unites 11 countries and almost as many languages. Cycle tourists therefore need to have a few terms in the respective language in their panniers as a contribution to European understanding! Below is a short overview of useful terms.

# ENGLISH

# Salutations Good morning

Hello Good evening How are things?

#### Overnight stay Hotel (Youth) hostel Camping

With breakfast

# **Bicvcle terms**

Bicycle Bicycle shelter Bicycle hire Bicycle route Bicycle repair

# Culinary/Beverages

Restaurant Café Water (Sparkling/Still) Теа Coffee (with milk) Juice Beer Wine

# Emergencies

Accident Traffic accident Ш Hospital Ambulance Doctor Health insurance Saludos Buenos días Hola Buenas noches ¿Cómo estás?

SPANISH

### Quedarse por la noche Hotel Hostal/Albergue juvenil Camping Desayuno incluido

# Términos bicicleta

Bicicleta Area de descanso Alquiler de bicicletas Ruta ciclista Reparación de bicicletas

# Culinaria/Bebidas

Restaurante Café Agua (con gas/natural) Τé Café (con leche) 7umo Cerveza Vino

# Emergencias

Accidente Accidente de tráfico Enfermo Hospital Ambulancia Médico Seguro de Salud

# Salutations Bonjour Bonjour Bonsoir Comment ça va?

FRENCH

Vocabulaire vélo

Location de vélo

Réparation de vélo

Alimentation/Boissons

Abri de vélo

Véloroute

Vélo

Nuitée Hôtel Auberge de jeunesse Camping Petit-déjeuner inclus

Restaurant Café /Bar Eau (Pétillante/Plate) Thé Café (au lait) Jus Bière Vin

Urgences

Accident

Malade

Hôpital

Docteur

Ambulance

Assurance santé

Accident de la route

# Saluti

Buongiorno Buongiorno Buonasera Come va?

ITALIAN

# Pernottamento

Albergo/Hotel Ostello (della gioventù) Camping/Campeggio Con colazione

# Termini bicicletta

Bicicletta Parcheggio protetto per bici Noleggio biciclette Ciclovia Riparazione bici

# Culinario/Bevande

Ristorante Café /Bar Acqua (frizzante/ferma) Τè Caffè (con latte) Succo Birra Vino

# Emergenze

Incidente Incidente stradale Malato Ospedale Ambulanza Medico Salute Assicurazione

CÁDIZ, SPAIN

# kam ¿Reparación? Thế Ποδήλατο

# SLOVENE

Pozdravi Dobro jutro Zdravo / živjo Dober večer Kako gre?

# Nočitev

Hotel Mladinski hotel/hostel Kamp Z zajtrkom

# Pogoji kolesarjenje

Kolo / bicikel Kolesarnica Najem kolesa Kolesarska pot Kolesarski servis

# Kulinarika/Pijače

Restavrant Kavarna Voda (gaziranan/naravna) Čaj Kava (z mlekom) Sok Pivo Vino

# Izredne razmere

Nesreća Prometna nesreća Bolan Bolnica Rešilec Zdravnik Zdravstveno zavarovanje

# CROATIAN

Pozdravi Dobro jutro Bok Dobra večer Kako si?

# Noćenje

Hotel (Omladinski) hostel Kampiranje S doručkom

# Biciklistički izrazi

Bicikl Zaklon za bicikle Najam bicikla Biciklistička ruta Biciklistički servis

# Kulinarski/Napitci

Restoran Caffe/Bar/Bistro Voda (Gazirana/Negazirana) Čaj Kava (s mlijekom) Sok Pivo Vino

# Hitne situacije

Nesreća Prometna nezgoda Bolestan Bolnica Hitna pomoć Liječnik/Doktor Zdravstveno osiguranje GREEK

Chairetismoí Kalimera Gia Kalo apogevma Ti ginete?

# Olonýktia paramoní

Xenodochio Xenonas neon/hostel Camping Me proino

# Óroi podilátou

Podilato Katafigio gia podilata Enikiasi podilatou Podilatiki diadromi Sinergio podilatou

# Mageirikí/Potá

Estiatorio Kafe Nero me/choris anthrakiko Tsai Kafes (me gala) Chimos Bira Krasi

## Éktaktes anánkes

Atichima Trocheo atichima Arostos Nosokomio Asthenoforo Yatros Asfalia igias

# TURKISH

## Selamlar Günaydın Merhaba İyi akşamlar Ne haber?

Gecelik konaklama

Otel Pansiyon Kamp yapmak/kampçılık Kahvaltı dahil

# Bisiklet terimleri

Bisiklet Bisiklet park yeri Bisiklet kiralama Bisiklet rotası Bisiklet tamiri/bakımı

# Yiyecek/İçecek

Restaurant Kafe Su Çay Kahve (sütlü) Meyve Suyu Bira Şarap

# Acil durumlar

Kaza Trafik kazası Hasta Hastane Ambulans Doktor Sağlık sigortası



N PEDRO DEL PINATAR, MURCIA, SPAIN

# **EuroVelo** – the heart of Europe wide cycling

Creating long distance cycle routes with a total length of over 70,000 kilometres was the aim when the idea in the mid 1990s to establish a Europe wide network of cycle routes was born. Project leadership was taken up by the European Cyclists Federation (ECF) together with the Danish De Frie Fugle organisation and Sustrans, the British association. The ECF has been solely responsible for the project since 2007.

The EuroVelo network of cycle routes consists of 16 long distance cycle route of which ten run in a north-south direction and four in a west-east direction. Two other routes are circular around the Baltic and North seas. A reason for the initiative was the intention to make borderless cycling possible as cyclists often do not even notice that they have crossed a frontier into another country.

# Supported by the EU

Since 2009, the EU has provided support for individual actions for the development of the network, including two projects related to EuroVelo 8 – Mediterranean Route. The current Mediterranean project – MEDCYCLETOUR – is an important one as there is a huge flow of tourists to the Mediterranean Sea, but cycle tourism and sustainable tourism have only started to be developed in this region recently.



Atlantic Coast Route	
North Cape to Sagres	

11,500 km

4,450 km

7,050 km

7.500 km

2	Capitals Route	5,000 km
	Galway to Moscow	

- 3
   Pilgrims Route
   5,400 km

   Trondheim to Santiago de Compostela
   5,100 km

   4
   Central Europe Route
   5,100 km
- 4 Central Europe Route Roscoff to Kiev
- 5 Via Romea Francigena 3,250 km London to Rome and Brindisi
- 6 Atlantic-Black Sea Nantes to Constanta
- 7 Sun Route North Cape to Malta
- 8 Mediterranean Route Cádiz to Cyprus

		Gdansk to Pula	2,000 km
1	10	Baltic Sea Cycle Route Hansa Circuit	9,000 km
1	11	East Europe Route North Cape to Athens	6,550 km
1	12	North Sea Cycle Route North Circuit	6,800 km

**Baltic-Adriatic** 

- 13 Iron Curtain Trail 9,950 km Barents Sea to Black Sea
- **15** Rhine Cycle Route 1,500 km Andermatt to Hoek van Holland
- **17** Rhone Cycle Route 1,050 km Andermatt to Mediterranean
- **19** Meuse Cycle Route 1,100 km Langres to Hoek van Holland

Route information, maps, guides and other resources available at **www.eurovelo.com** 

2 050 6

CÁDIZ, SPAIN



# From **Cádiz** to **Elche**

The coastline between Cádiz and Elche is a journey of contrasts. It is dotted with unspoilt beaches, steep cliffs, marshes full of life and natural spaces with diverse ecosystems with a pleasant temperature. At any time of the year, the route along this coast allows you to get to know various towns and villages with a rich cultural and gastronomic heritage.

Between Cádiz, the old Phoenician Gadir, to Elche, the Iberian city of Ilici, you can visit the old Roman city of Bolonia; the forests of tertiary origin in Los Alcornocales; the crowded and tourist Costa del Sol and its capital, Málaga; the tropical crops in the area of Almuñecar; and the wild beaches of the coast of Almería. In its last stretch, near Elche, the landscapes are very calm, full of orchards.



#### OSTA CÁLIDA, MURCIA, SPAIN



# INFO

Further information about cycling on EuroVelo routes in Spain can be found on the website **www.eurovelospain. com/eurovelo-espana/eurovelo-8** 



# CÁDIZ – MÁLAGA SECTION 1 - 300 km

# FROM 0-300 KM

Cádiz – San Fernando – Chiclana de la Frontera – Conil – Barbate – Zahara de los Atunes – Facinas – Los Barrios – San Roque – Castellar de la Frontera – Torreguadiaro – Estepona – San Pedro de Alcantara – Marbella – Fuengirola – Benalmádena – Torremolinos – Málaga

# MÁLAGA – ALMERÍA SECTION 2 - 222 km

# FROM 300-522 KM

Málaga – Rincón de la Victoria – Torre del Mar – Torrox – Nerja – Almuñécar – Salobreña – Motril – Calahonda – Castell de Ferro - La Mamola – La Rábita – Adra – El Ejido – Roquetas de Mar – Aquadulce – **Almería** 

# SIGHTS AND ATTRACTIONS

#### City of Sevilla

Explore its enormous historical and artistic heritage.

#### Province of Cádiz Visit the Archaeological Complex Baelo Claudia and Playa

de Bologna.

# ALMERÍA – ÁGUILAS SECTION 3 - 157 km

# FROM 522-679 KM

Almería – Cabo de Gata – La Fabriquilla – San José – Pozo los Frailes – Rodalquilar – Fernán Pérez – Aguamarga – Carboneras – Mojácar – Garrucha – Vera – Villaricos – San Juan de los Terreros – Águilas

# ÁGUILAS - ELCHE SECTION 4 - 268 km

# FROM 679-947 KM

**Águilas** – Calabardina – Puntas de Calnegre – Puerto de Mazarrón – Cartagena – Portman – Los Alcázares – San Javier – San Pedro del Pinatar – Murcia – **Elche** 



# TOURIST INFORMATION CENTRES

Oficina Municipal de Turismo de Cádiz Paseo de Canalejas, s/n +34 956 241 001 turismo.cadiz.es

Los Alcornocales Natural Park Ctra. C-2228 (km 1) Alcalá de los Gazules +34 685 122 686 cvelaljibe@reservatuvisita.es

Municipal Tourist Office, Conil de la Frontera C/ Carretera 1 +34 956 440 501 www.turismo.conil.org

Municipal Tourist Office, Málaga Plaza de la Marina 11 +34 951 926 020 www.malagaturismo.com

Patronato Provincial de Turismo de Málaga C/ Pacífico 54 +34 952 069 900 www.malaga.es/es/turismo

Municipal Tourist Office, Motril Plaza de las Comunidades Autónomas, s/n +34 958 825 481 motrilturismo.com

Municipal Tourist Office, Almería Plaza de la Constitución, s/n +34 950 210 538 www.turismodealmeria.org

Tourist office, Águilas Plaza Antonio Cortijos, s/n +34 968 493 285 www.aguilas.es

Tourist office, Cartagena Plaza A. Bastarreche, s/n +34 958 128 955 www.cartagenaturismo.es

Tourist office, Murcia Plaza Cardenal Belluga, Edificio Ayuntamiento +34 968 358 749 www.turismodemurcia.es

# SIGHTS AND ATTRACTIONS

#### Baelo Claudia and Bolonia Beach

The archaeological ensemble gives evidence of the Roman settlement from 2nd Century AD. The natural environment in the Estrecho Nature Park grants Bolonia a place of honour among the best beaches in Europe.

#### Los Alcornocales Nature Park

The biological wealth and diversity of Los Alcornocales Nature Park and other natural enclaves form an important part of the Mediterranean forest landscape.

#### The Region of Málaga

Milenaria Ronda, famous for its romantic legends of bandits; Sierra de las Nieves Natural Park; El Caminito del Rey and the Ecological Park Desfiladero de los Gaitanes; and Málaga's Costa del Sol.

#### The Museums of Málaga

Picasso Museum, located in Buenavista Palace, shows the permanent collection of this artist. The extension of Centre Pompidou in Malaga, with its experimental character, and Casa Museo Thyssen, in Villalón Palace.

## The District of Las Alpujarras and Sierra Nevada

Less than 100 km from the sea, Sierra Nevada Ski and Mountain resort, offers a wide sports program during the year. The region of Las Alpujarras is a mountainous area known for its villages with houses staggered on the slopes and its rich cuisine.

#### The Region of Almería

The monumental complex of the Alcazaba de Almería; Salinas de Cabo de Gata and its beaches; Cabo de Gata-Níjar Natural Park; and the Caves of Sorbas.

#### Cabo de Gata Nature Park and Salt Fields

One of the best preserved natural areas along the Mediterranean coast. The salt fields have a great ecological value as the habitat of several plant and animal species.

#### The Caves of Nerja and the Cliffs of Maro-Cerro Gordo

Paraje Natural de los Acantilados de Maro – Cerro Gordo gives the chance of enjoying huge cliffs over the sea, as well as lovely beaches and quiet coves on the coast. With a total length of 4,823 m, the Cuevas de Nerja are a must see!

The Alhambra de Granada

UNESCO World Heritage Site that was once the residence of nasrid kings in Granada and it is strategically placed the



# BIKE SERVICE

**Cádiz** Urban Bike Cádiz

/ Fermin Salvochea 18 34 664 081 381

# Conil Ricicle

cicletas iente del Gallo 3.441.536

## Los Barrios Runbaik C/ Padre Damaso

**Málaga – 29680 Estepona** El Tourmalet C/ Parque Central 9

### Málaga – 29601 Marbella ONE BIKE C/ Serenata s/n Urb. Huerto del Cura

Málaga – 29631 Benalmádena Wild Bikes shop Av. Cdad. de Melilla 38

Av. Cdad. de Mellila 38

C/ Don Algonso Palazon Clemares 3 +34 968 935 665

#### Torre del Mar BikeShop C/ Pintor Cipirano Maldonado Jimenez 5 +34 649 661 184

top of a hill overlooking the city and Vega de Granada. It is located on the left bank of the Darro river.

#### Erosiones de Bolnuevo

One of Mazarrón's most attractive places to visit. Known as the "Enchanted City", it is like a strange landscape, almost magical, where the wind and water erosion has created a whimsical rock formation shaped over millions of years.

#### City of Cartagena

With more than 3,000 years of history, this city has been the scene of the most outstanding passages throughout time. This Punic, Roman, military and art nouveau city is a must see!

## City of Murcia

The city has Arab origins and a close relationship with the fertile meadow of the river Segura. The local cuisine, folklore, parades and typical products are not to be missed while the old town includes some narrow streets and one of the most impressive cathedrals of Spain where you will step back in time. This is the capital of the eternal spring.

Almuñécar Costa Tropical Cycling Av. Costa del Sol 34 +34 634 382 848

Motril Bull Bikes C/ Londres +34 958 977 22

Almería Filabres BikeShop Av. Carlos III, Aguadulce +34 950 443 249

Carboneras PJ Bikes C/ Cádiz +34 675 610 792

**Águilas** Bici Burú C/ Isidoro de la Cierva 3 +34 968 413 240

968 413 240

# **EXCURSION**

# Cádiz with its cycle network bordering the sea

Cádiz is the oldest Western Europe city, which throughout history has been closely linked to the sea. Its urban cycle network runs through squares, churches, watchtowers, monuments and gardens with thousand-year-old species, and it allows to enjoy the climate, the happiness in the streets and the seaside culinary delights. Cádiz city, placed in a privileged site between the Atlantic and the Mediterranean, is located in a small island that is connected to the continent by a long stretch of sand that gives continuity to the cyclist route Europelo 8 in Andalusia.

# More information on www.turismo.cadiz.es



Cartagena Ciclos Currá Calle Jabonerías, 69 +34 968 52 38 31

Murcia Ciclos Conde Calle Joaquin Blume 6, Cehegír +34 968 742 320

Murcia Bicicletas Naga Calle Acisclo Díaz, 15 +34 637713328

Orihuela BikeCenter Calle Obispo Rocamora 75 +34 966 340 952







DUNAS DE GUARDAMAR, VALENCIA, SPAIN

# From **Elche** to **Barcelona**

Running parallel to the Mediterranean Sea, large and wide white sand beaches await you along Costa de Valencia, Costa del Azahar and Costa Daurada.

The route runs through the countryside bicycle paths through the province of Alicante. In the city of Alicante, called City of Light, revisit more than 3,000 years of history in the remains of old civilizations. The cities of Cocentaina, Alcoy and Ibi have a great cultural and historical interest as well. EuroVelo 8 passes through small towns within the province of València, where the main attractions are natural areas such as the famous Albufera Nature Park.

Reaching the city of València, you can witness how centenary traditions live together with modernity: sea and city combine alongside green farms over a modern urban scheme. Sagunto is a highly attractive tourist location with a wide range of cultural centres to explore. In Castellón, Peñíscola represented the fictional city of Meereen in "Game of Thrones". The stage ends by passing Tarragona on the way to the iconic Mediterranean metropolis of Barcelona.

# ELCHE - VALÈNCIA SECTION 1 - 255 km

# FROM 947-1,202 KM

Elche – Santa Pola – San Vicente del Raspeig – Alicante – Cocentaina – Alcoy – Ibi – Muro de Alcoy – Cullera – Gandía – Alboraya – València



# **VALÈNCIA – PEÑÍSCOLA** SECTION 2 - 158 km

# FROM 1,202-1,360 KM

València – Burriana – Sagunto – Oropesa del Mar – Benicàssim – Castellón de la Plana – Vinaròs – Benicarló – **Peñíscola** 

# PEÑÍSCOLA – BARCELONA SECTION 3 - 237 km

# FROM 1,360-1,597 KM

**Peñíscola** – Ulldecona – L'Aldea – L'Ampolla – L'Ametlla de Mar – Tarragona – Roda de Berà – Castelldefels – **Barcelona** 



# **EXCURSION**

# Prat de Cabanes-Torreblanca Nature Park

One thin line of shingles, pebbles and sandy deposits separates the sea from a marshy area formerly known as the home of ducks (Albalat dels Ànecs). Today it provides shelter for birds such as the collared pratincole and the peregrine falcon. Nearby one can visit various old watchtowers along the coast: Capicorb (Alcalà de Xivert), Torrenostra (Torreblanca) and Torre la Sal (Cabanes).

# SIGHTS AND ATTRACTIONS

#### **Elche Palm Forest**

Considered the biggest in Europe, the Palmeral, 2 km long and 1 km wide, surrounds the town's historical neighbourhoods and was declared Human Heritage Monument on the year 2000.

#### Maigmó Greenway

Although the railway never actually entered into service, today we can put these feats of engineering to good use as we travel along this adventurous and enjoyable cycling Greenway.

#### Carrascar de la Font Roja

One of the best-preserved Mediterranean forests in the land. Each of the areas has its own associated fauna, including mammals reptiles and above all birds.

#### Protected Landscape of Serpis River

Approximately 12.000 hectare it has belongs to the set of Protected Natural Spaces of the Region of Valencia since

+34 964 358 688

2007. The landscape offers exceptional richness and culture shaped by the presence of Serpis River.

#### Albufera Nature Park

A slim strip of coastline protects it from the sea, and on this strip of land, sand dunes have formed. La Albufera is an important stopover point for migratory birds and a nesting area for resident birds.

#### València Historical Centre

The outer ring of the ancient city and the inner area contained within the Moorish walls are full of archaeological remains of civic and religious buildings.

#### Sagunto Castle

Within the walls visitors can find innumerable historical treasures from Iberian, Roman, medieval or modern epochs. All this is distributed between seven spaces with a formidable panoramic view of the surrounding region.

#### Desert de les Palmes Nature Park

A coastal range of mountains, rising up from the otherwise flat La Plana district. Other points of interest are the Bartolo peak (729 m), the castles of Miravet and Montornés, the Carmelite convent or hermitage of the Les Santes.

#### Castle of Papa Luna

The castle of Peñíscola is of great architectural interest and conserves important works from the times of the Pontiff. The Papal Basilica of Benedicto XIII is complemented with the throne room.

#### Ebre Delta

With a 320 square km surface, it is the largest aquatic habitat in Catalonia with a rich biodiversity. Dive with tunas, birdwatch or go along the delta in a kayak! The rice from Ebre Delta is world renowned for its taste and quality.

#### Roman Route in Tarragona

Composed of several historical sites such as a 1,100 m wall, a provincial forum, a well preserved Roman circus and an amphitheatre.

#### La Ramblas in Barcelona

The most famous boulevard to discover in Barcelona. We recommend going early in the morning to feel the flavour of the flowers just as the shops open.



# **BIKE SERVICE**

#### Ochoa Bikes Carrer de Sant Ramon 63 03560 El Campello +34 965 634 228

Moraira Cycling Calle Naranco de Bulnes 6, 03724 Moraira +34 622 655 174

MO'bike

**Bicischiva Vilareal** 

Costa de Azahar MTB

Avinguda dels Països Catalans 50, 43007 Tarragona +34 877 053 895

L'Almacen

Teknibike

Tot Bike Ctra. de Valls 20, 43700 Vendrell +34 977 665 813

Happy Bike Shop Avinguda Meridiana 28, 08018 Barcelona +34 930 218 536

# TOURIST INFORMATION CENTRES

#### Tourist Info Elx Plaça del Parc 3, 03202 Elche +34 966 658 196 www.visitelche.com

Tourist Info Santa Pola

Plaza Diputacion s/n, 03130 Santa Pola +34 966 692 276 www.turismosantapola.es

#### Tourist Info Alicante Avenida Rambla Méndez Núñez 41, 03002 Alicante. +34 965 200 000 www.comunitatvalenciana.com

Tourist Info Muro de Alcoy Placa Matzem s/n, 03830 Muro de Alcoy

#### +34 965 532 071 www.vilademuro.net

#### Tourist Info Gandía Avenida Marqués de Campo s/n, 46701 Gandía +34 962 877 788 www.gandiaturismo.com

Tourist Info Sagunto Plaza Cronista Chabret s/n, 46500 Sagunto +34 962 655 859 www.sagunt.es/turismo

#### Tourist Info Castellón Plaza de la Hierba s/n, 12001 Castellón de la Plana

www.comunitatvalenciana.com Tourist Info Peñíscola

Paseo Marítimo s/n, 12598 Peñíscola +34 964 480 208 www.peniscola.es

Tarragona Tourist Office Fortuny 4, 43001 Tarragona +34 977 233 415 www.catalunya.com

Barcelona Tourist Office Passeig de Gràcia 105, 08008 Barcelona +34 932 388 091 www.catalunya.com



# From **Barcelona** to **Béziers**

Imagine you can go from the beach to the snowy mountains in the Pyrenees. You can travel around small towns and big cities. Enjoy the Mediterranean cuisine accompanied by a fabulous wine that you can find along the route. Let the historical architecture take you on a journey through time as you pass from ancient Greek to Modernist influences.

This stage runs across Catalonia, from Barcelona to La Jonquera, then in the south of France to Béziers. Right now, the certified route is between Sils and La Jonquera. The Spanish part of the route is generally quite flat, except in the last 60 km where there are a lot of ramps, and you will find also different pavements (gravel surface, concrete, asphalt...)

In France, the route goes through a waterfront cycle track between sea and ponds: a green oasis with a wonderful biodiversity, a paradise for windsurfing. From Port La Nouvelle to Sète, the route follow three canals: Robine, Jonction and Le Canal du Midi which were, back in the day, used by horses pulling post raft. The Canal du Midi is worth a ride: this UNESCO World Heritage Site was built by a visionary business man in the 17th century that is a true masterpiece of architecture, making a link between Toulouse and the Mediterranean Sea.

# INFO

E-bike charging points are available in the following towns: Castellò d'Empúries, Torroella - L'Estartit, Palamós, Sant Feliu de Guíxols, Llagostera and Palafrugell.

# INFO

For a list of cycle friendly accommodation in Catalonia, visit the website www.viesverdes.cat/en/tourist-services/ lodging



# PALAFRUGELL – LA JONQUERA SECTION 2 - 87 km

# FROM 1,742-1,829 KM

Palafrugell – Torroella de Montgrí – Bellcaire d'Empordà – L'Escala – Sant Martí d'Empúries – Sant Pere Pescador – Castelló d'Empúries – Peralada – Capmany – La Jonquera

# LA JONQUERA – BEZIERS

# FROM 1,829-2,019 KM

La Jonquera – Argelès-sur-Mer – Leucate – Narbonne – Béziers



# BARCELONA – PALAFRUGELL SECTION 1 - 145 km

# FROM 1,597-1,742 KM

**Barcelona** – Sils – Caldes de Malavella – Llagostera – Santa Cristina d'Aro – Sant Felíu de Guíxols – Platja d'Aro – Calonge-Sant Antoni – Palamós – **Palafrugell** 



# SECTION 3 - 190 km



# SIGHTS AND ATTRACTIONS

# Museum Memorial de l'Exili in La Jonquera

The Exile Museum recalls the exiles brought about by the Civil War in Spain and Catalonia. It's located at the same border crossing where most of the exiles fled.

# Ecomuseum de la Farinera in Castelló d'Empúries

The Ecomuseum of la Farinera shows the industrial flour-making heritage of the village that used the Austro-Hungarian system.

# Aiguamolls de l'Empordà in Castelló d'Empúries

The Aiguamolls is one of the most important wetlands in Catalonia. You can see a wide variety of animals, especially birds.

INFO

## Illes Medes in L'Estartit

The Medes archipelago has seven islets. The Medes Islands are today one of the most important marine

# **EXCURSION**

# **Empuries. Greek and Roman** culture in Catalonia

During the visit you tread the streets of the Greek and the Roman city, delight with mosaics decorating the floors of the houses of the rich people or make a wish to the god Asclepius. A small museum displays a selection of objects found during the excavations, witnesses of city life such as children's toys, jewellery and personal belongings, household paints...

More information on www.macempuries.cat

#### flora and fauna reserves in the western Mediterranean. Companies operating in the area offer attractive trips in glass-bottomed boats around the islands.

# Museum de la Mediterrània in Torroella de Montorí

The Mediterranean Museum offers a participatory experence that invites you to smell the flavours of the Mediterranean, hear their sounds and music, touch history and enjoy a panoramic audio-visual about the Mediterranean reality today.

# Museu de l'Anxova i de la Sal in L'Escala

The museum of salt and anchovy shows the history of fishing and salting blue fish from the XVII century to nowadays. A unique heritage and knowledge of Catalonian coast.

# Museum del Suro in Palafrugell

The cork museum preserves, interprets and highlights the heritage of the world structure around the cork.

Olive oil (different locations along the route) Appellation of origin Empordà. Extra virgin olive oil is the

# TOURIST INFORMATION CENTRES

Officina de turisme de Sant Feliu de Guíxols Pl. Monestir s/n +34 972 820 051 www.visitguixols.com

# Officina de turisme de Santa Cristina d'Aro +34 972 837 010 www.visitsantacristina.cat

Officina de turisme de Palamós Pg. del Mar 22 +34 972 600 550 www.visitpalamos.cat

Officina de turisme de Palafrugell Av. de la generalitat 33 +34 972 300 228 www.visitpalafrugell.cat

cornerstone of the famous Mediterranean diet. Along the route you will have opportunity to find mills where you can see how to produce oil and taste it.

# Empordà wine (different locations along the route)

You can find red, white and rosé wines. A speciality of the area is the Garnatxa, a naturally sweet wine, full-bodied, with the flavour of the grape. The organic wines, the Misteles, the wines produced from over-ripe grapes and the sparkling wines complete the range of wines.

# Fort of Bellegarde

The fort was built by Vauban, famous French military architect, in 1679. You reach the site by a steep road from Perthus. The panoramic view at the border between France and Spain is unforgettable.

# The chapel of Juhèques in Torreilles

Surrounded by a magnificent park with many species, the chapel is a place of religious, cultural and festive. The site

Officina de turisme de L'Escala Pl. de les Escoles 1 +34 972 770 603 www.visitlescala.com

Officina de turisme de Peralada +34 972 538 840 www.ca.visitperalada.cat

Office de Tourisme de Le Perthus 28 Avenue de France 66480 +33 468 542 753 www.le-perthus.com

Office de Tourisme d'Argèles-sur-Mer

Place de l'Europe 66700 +33 468 811 585 www.argeles-sur-mer.com Place François Arago 66000 +33 468 663 030 www.perpignantourisme.com

Office de Tourisme de Perpignan

Office de Tourisme de Narbonne 31 Rue Jean Jaurès 11100 +33 468 651 560 www.narbonne-tourisme.com

Office de Tourisme du Canal Du Midi Au Saint Chinian Quai Elie Amouroux 34310 +33 467 378 529 www.tourismecanaldumidi.fr

Office de Tourisme de Béziers Mediterranée Place du Forum 34500 +33 499 413 636 www.beziers-mediterranee.com

includes an entrance courtyard and 17th century buildings that once housed hermits-keepers.

# Remains of Leucate Castle

It served as a garrison during the religious wars and allowed to repel the Spanish invader in the 15th century before being demolished. It was renovated in the 90s.

# Palace of the Archbishops in Narbonne

Neo Gothic style, the facade is framed by two square towers. Today, the site houses the cathedral and includes a rich collection of archaeological remains and artwork.

# 9 locks from Fonseranes to Béziers

UNESCO World Heritage Site with major works of art on the Canal du Midi imagined by Paul Riguet. Discover this spectacular work by taking the newly developed discovery trail to highlight the site.

# **BIKE SERVICE**

L'Estartit: Gaia Guies, Freu 51, +34 678 074 122

Llagostera: Vida Bike. 2nd hand bicycles, Mas Xifre Veïnta de Brugurera 3 Palafrugell: Cycles JK, Àngel Guimer<u>à 49, +34 972 610 709</u> Palamós: Bicicletes Esteve, President Macià 100, +34 972 65 37 07 Sant Antoni de Calonge: Aposta X l'elèctica, Passeig Josep Mundet 83, +34 649 446 827 Sant Feliu de Guíxols: Ayats Cycles, Ctra de Palamós 164, +34 972 821 537 Sant Feliu de Guíxols: Bravamar, El Tinglado del Port, +34 667 769 180 Sant Feliu de Guíxols: Taxi Bikes Antoni Juanals, Ctra Girona 215 1r, +34 699 365 253 Sant Feliu de Guíxols: Bikes a dojo, Rambla Joan Borda 32, +34 972 321 146

France: To check services along the route (Accueil Vélo) visit www.lamediterraneeavelo.com

For more information about the French part of the route, visit La Méditerranée à vélo: www.lamediterraneeavelo.com

EUROVELO 8 | FROM BARCELONA TO BEZIERS 41



Following this stage, you will travel along the Mediterranean shore passing famous seaside resorts and fishing ports. The cycle route goes through Camargue, its ponds, rice fields, birds and bulls, before moving slowly to Provence through vineyards and olive trees. From Tarascon, entering the Parc Naturel Régional des Alpilles, the route uses narrow, calm and signposted roads. Among plane trees, small canals and farm properties, this itinerary follows a greenway. Located at the foot of Alpilles, the route crosses traditional villages.

From Cavaillon to Robion, the cycle route uses the itinerary "Autour du Luberon" with a first section of 37 km along the Caladon river, most enjoyable for a family ride, then up the perched villages and landscapes of Petit Luberon hills. The itinerary "Les Ocres à vélo" enables a complete immersion in the red and yellow colors of the village of Roussillon and the "Provençal Colorado", lavender fields, vines, Roman heritage and dried stone walls and bories. Starting with Céreste up to Manosque is the land of "Haute Provence" characteristic with quiet signposted paths and roads along picturesque villages.

From Draguignan, the cycle route connects to La Vigne à Vélo. Then, you will see the perched villages of the Pays de Fayence. The cycle route reaches the littoral through the villages of Pays Grassois. Between Cannes and Nice, the itinerary follows the seaside via Antibes, Cagnes-sur-Mer and Villeneuve-Loubet.



# TOURIST INFORMATION CENTRES

To check services along the route (Accueil Vélo) visit www.lamediterraneeavelo.com



# **BEZIERS – MONTPELLIER** SECTION 1 - 93 km

FROM 2019-2113 KM

Beziers - Agde - Sète - Montpellier



# MONTPELLIER – CAVAILLON SECTION 2 - 133 km

# FROM 2,113-2,246 KM

Montpellier – Tarascon – Cavaillon



# CAVAILLON – DRAGUIGNAN SECTION 3 - 244 km

FROM 2,246-2,490 KM

Cavaillon – Manosque – Draguignan

# DRAGUIGNAN – NICE SECTION 4 - 142 km

FROM 2,490-2,632 KM

Draguignan - Grasse - Antibes - Cannes - Nice

# INFO

For more information about the French part of the route, visit the following websites:

- La Méditerranée à vélo: www.lamediterraneeavelo.com
- Travel journey of the Poulets Bicyclettes on the Mediterranean Route: lamediterraneeavelo.wordpress.com
- Véloroute du canal des 2 mers à vélo: www.canaldes2mersavelo.com
- ViaRhôna: www.viarhona.com
- CRT Occitanie: www.tourisme-occitanie.com
- CRT PACA: www.tourismepaca.fr
- CRT Côte d'Azur France: www.cotedazur-tourisme.com
- Pyrénées Orientales Tourisme: www.tourisme-pyreneesorientales.com
- Aude Tourisme: www.audetourisme.com
- Hérault Tourisme: www.herault-tourisme.com
- Gard Tourisme: www.tourismegard.com
- Provence Tourisme (Bouches-du-Rhône): www.myprovence.fr
- Vaucluse Provence attractivité (Vaucluse): www.provence-a-velo.fr
- ADT des Alpes-de-Haute-Provence: www.tourisme-alpes-haute-provence.com
- Var Tourisme: www.visitvar.fr
- Chemins des Parcs: www.cheminsdesparcs.fr
- Vélo Loisir Provence: www.veloloisirprovence.com

# SIGHTS AND ATTRACTIONS

## City of Agde

As in a play in four acts, here comes the Canal du Midi and the round lock of Agde, a World Heritage Site by UNESCO, the museum of the Ephèbe d'Agde, and Pézenas, city of art and history, also city of Molière where his memory hovers over the Gély's barber shop.

#### Aigues-Mortes Gard Camargue

Land of bulls, horses and migratory birds, the Gard Camargue unrolls a unique natural environment from which appears Aigues-Mortes, symbol of the power of Saint-Louis. Its ramparts are fitted with six towers, along the rampart walk stand the "fleur de sel" salt mounds from the Salins du Midi.

# **BIKE SERVICE**

To check services along the route (Accueil Vélo) visit www.lamediterraneeavelo.com



# City of Sète

The authenticity of the "Singular Island" is obvious: fishing, pleasure and trade harbour, Sète lives in accordance with the flow of the sea, in an armada of old ships, gathered in spring or summer, during the water jousts at the terminus of the Canal du Midi.

## La Grande Motte

Paradise of soft mobility in the shade of pines, the only French city labeled "heritage of the Twentieth Century" in its entirety, La Grande Motte also gives favour to green spaces and water sports on 7 km of sandy beaches full of restaurants and shops.

# The fortress of Tarascon, access way to the Alpilles Natural Regional Park

The castle of Tarascon is one of the most beautiful fortresses of Europe built by the Princes of Anjou, Counts of Provence. Over the centuries, the building became a

prison and a detention house until 1926. Today, the castle is a shelter for the René d'Anjou art center which offers many exhibitions of contemporary art creation.

#### Saint-Rémy de Provence

In the heart of the Alpilles, this city famous for being one of the major inspirations of Vincent Van Gogh, is full of treasures. Lovers of old stones will be conquered by the centre and the ancient remains. And gourmets will delight with a local food original menu at the "Terrasses de l'image".

# Julien Bridge on Via Domitia, Luberon Natural Regional Park

The Pont Julien was built on Via Domitia, the oldest road in France built by the Romans, which connected Spain to Italy. Julius Caesar ordered its construction between 27 BC and 14 AD. This three arches limestone bridge spans the Calavon River.

# **EXCURSION**

# Grasse, world capital of perfume and UNESCO site

A 5 km marked route leads you to this eleventh century city, city of art and history, balcony of the Mediterranean, between the sea and the mountains. Grasse offers a way of life in the heart of the territory, in the land of "terraces" and olive groves. Cradle of the global perfume industry - the perfume and flavour industry employs 2,700 people for a turnover of 600 million euros - it has just been labeled by UNESCO as Intangible Cultural Heritage for "Perfume-related know-how in the Pays de Grasse".

More information on www.ville-grasse.fr

## The Sillans waterfall, Verdon Natural Regional Park


The village of Sillans, Provençal jewel protected by its fortified walls and defensive towers is surrounded by vegetation. The river Bresque runs nearby. And not far, the beautiful waterfall that flows below gives the village magic and freshness. A belvedere has been arranged to admire it from its full height.

#### Antibes' Fort Carré

Located on the Saint-Roch peninsula, once a defensive building, it is today the proud landmark of the city and a museum listed as a Historic Monument.

# Castle of Nice and its panorama on the Baie des Anges

The remains of the castle are perched on a rocky promontory between the old port and the Promenade des Anglais. Built in the eleventh Century, the castle was dismantled in 1706 by Louis XIV. Since then, a beautiful garden allows to contemplate the breathtaking view on the Baie des Anges.



# The stage starts in Nice and then crosses the little French stretch that separates France from Italy.

The road from Nice to Menton is rich with spectacular panoramas, both natural and architectural. After having crossed the French border in Ventimiglia, the EuroVelo 8 itinerary climbs up till Cuneo on its way to the city of Turin.

# INFO

Please note that an **alternative itinerary is being planned** up the Roja valley near Ventimiglia. In the meantime, it is served by an interregional transboundary train (**www.trenitalia.com**) with bicycle carriage with two couples of trips a day in both directions. The railway is one of the most spectacular in the world. The rail trip is itself an experience!



ENTON, FRANCE



# NICE - LIMONE

# SECTION 1 - 88 km

# FROM 2,632-2,720 KM

Nice – Menton – Ventimiglia – Limone



ENTON, FRANCE



# SALUZZO – TURIN

# FROM 2,810-2,892 KM

Saluzzo – San Firmino – Villafranca Piemonte – Pancalieri – Carignano – Moncalieri – Turin

# LIMONE – SALUZZO SECTION 2 - 90 km

# FROM 2,720-2,810 KM

Limone – Vernante – Robilante – Borgo San Dalmazzo – Cuneo – Dronero – **Saluzzo** 




# SECTION 3 - 82 km

# **EXCURSION**

# Corona di Delizie

The Corona di Delizie (Delights Crown) is a 90 km cycle ring encompassing the Residences of the Royal House of Savoy (UNESCO site) and the most beautiful natural and cultural gems around Turin. The three most important castles are the Valentino's one (today Architecture Faculty of the Politechnic), Rivoli (Museum of Contemporary Arts) and Venaria, famous for its garden. You can have a challenging excursion climbing the Superga hill or just take a stroll along the "Murazzi" (walls of the Po).

More information on www.bicitalia.org



# SIGHTS AND ATTRACTIONS

#### Beaulieu-sur-Mer

A beautiful Mediterranean resort village with its own marina on the French Riviera. Make sure to visit the Ancient Greek inspired Villa Kerylos built in the early 1990s by Theodore Reinach.

### Attractions in Monaco

If you deviate a bit from the itinerary, you can visit Monaco and its famous sights and attractions such as the Monte Carlo Casino, Port de Fontvieille, Formula 1 Grand Prix circuit and the 'Jardin Exotique'.

#### Promenade du Soleil in Menton

With the beach on side and the city on the other, experience the quintessential Mediterranean journey by cycling along this long promenade.

# Val Rahmeh Botanical Garden in Menton

Over a 100 years old, this garden houses many tropical and subtropical plants from Asia and South America. It was once only accessible to the nobility but opened to the public in 1967.

## Plage des Sablettes in Menton

You can find this splendid beach beneath the city's Saint-Michel Basilica. It offers a great view over the French-Italian border.

## Le Calandre Beach in Ventimiglia

Take a break on the sandy shores of the city. The beach is accessible by a cliff-side path which leads to clear waters and a spectacular view of the Mediterrenean.

## Giardini Botanici Hanbury in Ventimiglia

Known as one of the most beautiful gardens in Italy, it was established in 1867 by Sir Thomas Hanbury on a small, steep peninsula overlooking the sea. Make sure to check its vast collection of plants!

#### The Riserva Bianca in Limone

One of the oldest ski resorts in Italy. The ski area of the Riserva Bianca has over 80 km of slopes.

## City of Cuneo

Located near several mountain passes, the city is 500 m above sea level. Cyclists can visit its famous museums and monuments. Foodies should not miss Cuneo's specialty, the Cuneesi al rhum, small meringues with dark chocolate coating and a rumbased filling.

## Duomo di Saluzzo

Built in 1491, this historic cathedral stands out for its Lombard-Gothic style. Inside, you can admire the Baroque high altar and the 14th century wooden crucifix.

## City of Turin

The city is an important business hub and has a rich culture and history. We recommend stopping by the UNESCO site of Residences of the Royal House of Savoy as well as Turin's renowned National Museum of Cinema, art galleries and public squares.







# TOURIST INFORMATION CENTRES

lat Ventimiglia via Hanbury +39 0184 351183 www.visitrivieradeifiori.it

Agenzia di accoglienza e promozione turistica locale della provincia di Alessandria "Alexala" Piaza Santa Maria di Castello, 14 +39 0131 288095 www.alexala.it

Azienda turistica locale del Cuneese Via Pascal, 7 (piazza ex Foro Boario) +39 0171 690217 www.cuneoholiday.com

Ente turismo Alba Bra Langhe e Roero Piazza Risorgimento, 2 +39 0173 362807 www.langheroero.it

Agenzia di accoglienza e promozione turistica locale "Turismo Torino e Provincia" Uffici e Sede Legale Via Maria Vittoria, 19 +39 011 8185011 www.turismotorino.org





# **TURIN – PIEVE DEL CAIRO** SECTION 1 - 142 km

# FROM 2,892-3,034 KM

Turin – Chivasso – Casale Monferrato – Pieve del Cairo







# From **Turin** to Venice

ADANA, MANTUA, ITAL

For a list of bike-friendly tourist accommodations in Mantua, visit the website

www.eurovelo8mantova.eu/en

For most of this stage, EuroVelo 8 follows the course of the River Po. In the region of Mantua, the best gastronomy meets the majesty of the Po river. After connecting to the Adriatic, the route heads north along the outer islands of the Venice Lagoon.

Beginning in the lively city of Turin, the river and the cycle route make their way across gently undulating countryside largely on dedicated cycling infrastructure, which makes the route ideal for families or people new to cycling tourism.

The route does not directly meet the city of Mantua, although it is easily reachable by bike from the Po river cycling route. Cyclists can visit Sabbioneta with its defensive walls, the chessboard layout of the streets and public spaces. Viadana, a town famous for the MuVi museum.

The "Oltrepò Mantovano" territory, which is rich in beautiful courts, Matilde di Canossa's parish churches, water-pumps facilities and rural dwellings. Some suggestions to explore this region are the "Galleria del Premio" Museum in Suzzara, the "Po river" Museum in Revere, the "Tartufo" Museum in Borgofranco, the Oltrepò Mantovano Parks System, and tasting the "tirotto" bread of Felonica with the sparkling Lambrusco mantovano.

It is necessary to use ferries to island hop along Venice Lagoon, but we strongly recommend a visit to romantic Venice!

# PIEVE DEL CAIRO -SAN BENEDETTO PO SECTION 2 - 298 km

FROM 3,034-3,332 KM

Pieve del Cairo - Pavia - Piacenza - Cremona -Viadana – San Benedetto Po

# SAN BENEDETTO PO - VENICE SECTION 3 - 256 km

# FROM 3,332-3,588 KM

San Benedetto Po - Felonica - Ferrara - Mesola -Porto Viro - Venice

# 06 ITALY



# TOURIST INFORMATION CENTRES

To check services along the route, please visit the following touristic websites

#### Regione Emilia Romagna

www.comune.piacenza.it/benvenuti/iat-piacenza www.turismo.comune.parma.it/it/canali-tematici/servizi-efiere/servizi-turistici/uffici-informazione/iat-ufficio-informazione-e-accoglienza-turistica-di-parma

#### **Regione Lombardia**

www.in-lombardia.it/en

www.in-lombardia.it/it/punti-informazione/infopoint-casa-

www.in-lombardia.it/it/punti-informazione/infopoint-ufficio-turismo-del-comune-di-milano

www.in-lombardia.it/it/punti-informazione/ufficio-turistico-di-lodi

www.in-lombardia.it/it/punti-informazione/infopoint-cre-

## **Regione Veneto**

www.veneto.eu/EN/Touristic info www.veneto.eu/iat/elenco\_iat.asp?prov=RO&I=EN www.veneto.eu/iat/elenco\_iat.asp?prov=VE&I=EN



#### Oltrepò Mantovano Parks - MaB UNESCO "Po Grande"

Make sure to visit and enjoy the green scenery at the local parks in San Colombano, San Lorenzo and Golene di Foce Secchia e del Gruccione.

#### Grana Padano and Parmigiano-Reggiano cheese factories

Cyclists can book a visit to local cheese factories, where two of most famous PDO cheeses in the world are made!

#### Factory Outlets

You can buy cheeses, cured meats, fruit and vegetables directly from small and local farms.

#### Water Pumps Facilities

These impressive facilities can be found in San Matteo delle Chiaviche, Bagnolo San Vito, San Siro and Moglia di Sermide

# BIKE SERVICE

SIGHTS AND ATTRACTIONS

Situated in San Benedetto Po main square, the abbey

was founded in 1007 and soon became one of the most

important abbeys in the north of Italy. In 1513, Correggio

painted the refectory, while in 1537 Giulio Romano entirely

History, archeology, art and the environment intersect in

that can be found along the routes marked or in their

In this area straddling the provinces of Mantua and

Cremona, cyclists can visit the Nature Reserve "Torbiere

di Marcaria", interesting from a naturalistic and landscape

the territory of the Mincio Park. Cyclists can visit protected areas, Nature Reserves and Sites of Community Interest

Polirone Abbev

renovated the church.

Mincio River Park

immediate vicinity.

point of view.

Southern Oglio Park

Simonazzi Cicli Moto Scooter Via Valcarenghi 29 +39 376 919 290

Hotel Passacor

Canellini Ermanno e

Giovanni

Vanni

Free-Ride Via R. Chiarellotto 26 +39 376 615 599

Gobatti Valerio

Bike Suzzara di Finardi Cesare

Bioriva

Manfredini Claudio Via Cantoni Marca 5/B/C

Staffa Marco

www.iat.terredimantova.it/cicloturismo www.oltrepomantovano.eu/chi-siamo

1111

1044



# **Chartreuse of Pavia**

Founded in 1396, the Chartreuse is one of the most renowned monuments of Renaissance art in Italy. The building was completed in 1542 and was also used as a "mausoleum" for the Visconti dynasty. The church features cloisters for ceremonies and where the monks lived, worked and prayed absolutely alone. The guest rooms currently accommodate the Museum of the Chartreuse. The whole complex is surrounded by fields, lawns and vineyards. Inside, the church hosts valuable paintings, sculptures and decorations.

More information on www.certosadipavia. gov.it

Mantovabikexperience

V.F.King Speedy di Fava

# 07 ITALY - SLOVENIA - CROATIA



# From Venice to Rijeka

Following the coast of the Gulf of Venice at the northern end of the Adriatic Sea, travel through three different countries – Italy, Slovenia and Croatia – some unforgettable cities, kilometres of golden sand and some world class attractions.

After taking in all that Venice has to offer, the next major site that visitors heading eastwards will meet is the UNESCO World Heritage listed archaeological area of Aquileia. It is then a short ride to the cosmopolitan city of Trieste which was the main port of the Austro-Hungarian Empire. It retains many of the attractive buildings and public spaces that were built at that time.

The route in Slovenia known as Parenzana (the path of health and friendship) runs along the former narrow gauge railway. The railway connected Trieste with Poreč and has become a symbol of friendship between Slovenian, Italian and Croatian municipalities. Parenzana leads through old towns and villages and is directed through short illuminated and decorated tunnels crossing the valleys and climbs through the hills. INFO

Find more info about the Italian region of Friuli Venezia Giulia at www.turismofvg. it/bike





ITENAL, CROATIA

The route comes from Slovenia to Sečovlje/Plovanija border crossing and welcomes cyclists on the Croatian side of the Istrian peninsula. Continue on the Parenzana and follow idyllic roads through the vineyards and olive groves of Savudrija and picturesque fishing towns of Umag, Novigrad, Vrsar, Fažana and Medulin. Visit the town of Poreč, colourful town of Rovinj and Pula, the largest city in Istria. The hilly part of the Istrian peninsula gives insight to medieval towns such as Barban, Labin, Kršan and Plomin. Panoramic road D66 offers a stretch of Kvarner bay coastline with elegant Lovran and Opatija Riviera on the foothills of Učka Mountain. The section finishes in the city of Rijeka, the largest port in the country. Rijeka, the European Capital of Culture 2020, shouldn't be missed for its unique row of Baroque houses, as well as fascinating museums and diverse music and art scene set in an industrial ambience.

# VENICE – TRIESTE

SECTION 1 - 246 km

# FROM 3,588-3,834 KM

Venice – Jesolo – Lignano Sabbiadoro – Grado – Trieste



# PIRAN – ROVINJ SECTION 3 - 118 km

FROM 3,876-3,994 KM

Piran – Umag – Novigrad – Poreč – Rovinj

**TRIESTE – PIRAN** SECTION 2 - 42 km

FROM 3,834-3,876 KM

Trieste – Koper – Izola – Piran



CASTLE OF MIRAMARE, FRIULI VENEZIA GIULIA, ITALY

# ROVINJ – RIJEKA SECTION 4 - 184 km

FROM 3,994-4,178 KM

Rovinj – Pula – Labin – Opatija – Rijeka



# 07 ITALY - SLOVENIA - CROATIA



# SIGHTS AND ATTRACTIONS

#### Lignano Sabbiadoro

One of Italy's most renowned seaside resorts. Lignano actually encompasses three spirits: Sabbiadoro, perfect for shopping and nightlife; Pineta, for a quiet holiday surrounded by greenery; and Riviera, a relaxing area with a luxuriant maritime pine wood.

#### City of Aquileia

UNESCO World Heritage site featuring one of the largest and wealthiest cities of the Early Roman Empire, well explained in the National Archaeological Museum. The entire floor of the early Christian Basilica is a wonderful coloured mosaic of the 4th century.

#### Grado

It is known as "Island of the Sun", because its 8km of beaches are always exposed to the sun. Its picturesque historic center is of Venetian origin, a maze of narrow streets (calli) and small squares (campi) enriched by Roman archaeological remains and early Christian basilicas.

#### Isola della Cona

Natura 2000 protected area. Isola della Cona is part of the Natural Reserve called Foce dell'Isonzo, it is located along the last 15 km of the river Isonzo and has been recognised as best area in Italy for birdwatching.

#### City of Trieste and Miramare Castle

Austro-Hungarian influences are all evident in this port city's layout, which encompasses a medieval old city and a neoclassical Austrian guarter. A visit to Miramare Castle and park along the seacoast is an unforgettable experience!

#### City of Koper

It used to be an island and a salt panning town. The longstanding rule of the Venetian Republic has left a fantastic architectural heritage. Today, it's both a commercial and tourist city, continuing to develop its offer in terms of seaside resorts, nautical tourism, sports and shopping.

#### The Strunjan Landscape Park

A unique, preserved piece of a great biodiversity and conservation in the Gulf of Trieste. The natural reserve features up to 80 m high cliff the lagoon and saltpans.

#### Cape Savudrija Lighthouse

The oldest active lighthouse in the Adriatic, built in 1818.

#### The Euphrasian Basilica in Poreč

UNESCO listed cathedral complex famous for its figurative mosaics that are among the finest of its kind in Europe.

#### Aeropark in Vrsar

The Sports Airport Vrsar offers panoramic flights and old planes exhibition all year round.

#### Lim Bav

Lim Bay is part of the 35 km long Limska draga hollow that stretches almost to the very heart of Istria.

#### Batana House Eco Museum in Rovini

Museum dedicated to the fishing tradition of Rovini and traditional boat batana, inscribed in the UNESCO Register of Good Safeguarding practices for intangible cultural heritage of the world.

Amphitheater in Pula (the Arena of Pula) Built in the 1st century AD, Arena once was the site of

# **BIKE SERVICE**

A list of bike service shops for Friuli Venezia Giulia can be found at www.turismofvg.it/POI/Map

Velocenter Koper

Ritoša Gorkijeva ulica 8, 6310 Izola

Luma sport

Bikeart

Davor Bike Umag Prva Ulica 3A - Murine, 52470 Umag +385 98 532 427

Extremus Murvi 15, 52466 Novigrad +385 52 759 488

Lera Sport Rovinj Ulica Tina Ujevića 20, 52210 Rovinj +385 52 818 225

**Bike Peroj** 

Malupe Sport

**BRB** Sport F. Mošnja 5, Šišan, 52204 Ližnjan +385 52 574 680

Ciklus bicikli

**Bike Center Rabac** Ulica slobode 84, 52221 Rabac +385 91 902 8363

Bike Shop Rijeka "RI-Bike"

gladiator fights and today is the venue for many events since its capacity is around 5000 spectators.

#### Lungomare in Opatija

Famous 10 km long seafront promenade connecting Lovran and Volosko has been Opatija landmark for more than 100 years.

#### Učka Nature Park

The park encompasses Mount Učka and a part of the Ćićarija mountain range. The area is characterised by a particular climate and lush forest vegetation. Hike along the mythical and educational paths of the Park and enjoy spectacular view of Kvarner from Učka highest peak Vojak.

#### Trsat Castle in Rijeka

A lookout on a hill 138 meters above sea level offering a magnificent view of the Rijeka's Old City.

#### Astronomical Centre Rijeka

The first astronomy centre in Croatia that includes both an observatory and a planetarium with digital technology. A fine viewpoint from the hill of Sveti Križ.

#### Torpedo launch station in Rijeka

The torpedo was invented in Rijeka where the first torpedo factory in the world opened in 1875.

# TOURIST INFORMATION CENTRES

Lignano Pineta Tourist Office Via dei Pini 53, 33054 Lignano Pineta +390 43 142 2169 www.promoturismo.fvg.it

Aquileia Tourist Office Via Giulia Augusta 11, 33051 Aquileia +390 43 191 9491 www.promoturismo.fvg.it

Grado Tourist Office Viale D. Alighieri 66, 34073 Grado +390 43 187 7111 www.promoturismo.fvg.it

**Trieste Tourist Office** +390 40 347 8312 www.promoturismo.fvg.it

Portorož Tourist Board Obala 16, 6320 Portorož +386 56 742 220 www.portoroz.si

Tourist information centre Koper Titov trg 3, 6000 Koper +386 56 646 403 www.koper.si

Tourist information centre Izola Sončno nabrežje 4, 6310 Izola +386 56 401 050 www.visitizola.com

Istria County Tourist Board Pionirska 1, 52440 Poreč +385 52 452 797 www.istra.hr

Umag Tourist Board Trgovačka 6, 52470 Umag +385 52 741 363 www.coloursofistria.com

Novigrad Tourist Board Mandrač 29/A, 52466 Novigrad +385 52 757 075 www.coloursofistria.com

Photo: Ivo Biocina/CNTB

# **EXCURSION**

# **Brijuni National Park**

The Brijuni archipelago is located in the south of the Istrian peninsula and is easily reachable by boat from Fažana near Pula. The National Park features combination of untouched nature, fascinating history and cultural heritage. Enjoy relaxing 13 km bicycle ride along the island of Veliki Brijun unique nature, archaeological sites and ancient dinosaurs' tracks.

More information on www.parkovihrvatske.hr

Tourist Information Centre Poreč Zagrebačka 9, 52440 Poreč +385 52 451 293 www.myporec.com

Rovinj Tourist Board Obala Pina Budicina 12, 52210 Rovini www.rovinj-tourism.com

Tourism Office Pula Forum 3, 52100 Pula +385 52 219 197 www.pula-info.hr

**Tourist Information Centre Labin** Titov trg 2/1, 52220 Labin +385 52 855 560 www.istria-rabac.com

Tourist Information Centre Opatija M. Tita 128, 51410 Opatija www.visitopatija.com

57

**INFO** 





# From Rijeka to Zadar

# RIJEKA – OTOČAC SECTION 1 - 132 km

FROM 4,178-4,310 KM

Rijeka – Bribir – Krasno Polje – Otočac



# OTOČAC – ZADAR SECTION 2 - 218 km

# FROM 4,310-4,528 KM

Otočac – Gospić – Gračac – Obrovac – Nin – Zadar



Photo: Main Stard/CNTB



NIN, CROATIA

The route from Rijeka leads to the south on the panoramic coastal road D8 above historic towns of Bakar and Kraljevica to Križišće where it enters a spacious, green Vinodol valley.

Hilly and mountainous terrain starts from here on with numerous picturesque highland villages. The unforgettable views of the Adriatic Sea and its islands as well as the karst topography of the biggest Croatian mountain Velebit are the highlights of a significant part of this stage. Must see sights of Lika Region are the Visitors Center of Northern Velebit National Park in Krasno Polje, Gacka River valley and springs with traditional water mills in Sinac, Cave park Grabovača, Nikola Tesla Memorial Center in the village of Smiljan and the Cerovac Caves near Gračac. Returning to coastal Croatia cyclists are sure to have beautiful view of the Zrmanja River and its stunning canyon where several of Winnetou films were shot in the 1960's. Sandy lagoons and centuries old tradition of salt cropping are the highlights of the historic town of Nin. Finally, the vibrant atmosphere of the city of Zadar invites for a ride or relaxing walk along its waterfront to enjoy the most beautiful sunset in the world, as Alfred Hitchcock once said.

# SIGHTS AND ATTRACTIONS

#### Nova Kraljevica Castle and Visitors Center

A late-Renaissance castle representing just one part of the rich heritage of the noble Croatian families of Frankopan and Zrinski.

Photo: Ivan Šardi/CNTE

#### Celestial Labyrinths and the Glass Chapel of the Holy Cross in village Omar, Luka Krmpotska

The Labyrinths are connected to astronomical patterns with a highly positive effect on the environment while the Chapel is a monument of unique value and a rare example of Secession-style sacral architecture.

#### Velebit House - Northern Velebit National Park Visitors Centre in Krasno Polje

Information centre in the village of Krasno displaying the richness of cultural and natural values of Velebit mountain.

# Water Mills on the Gacka River in Sinac

Restored old wooden mills located in the area known as Majerovo vrilo where visitors can learn about methods of grinding grains – wheat, rye, millet and corn.

#### Bear Sanctuary in Kuterevo

A refuge for orphan brown bears ran by locals and international volunteers who help them to live there happily and safe.

# 08 CROATIA



# TOURIST INFORMATION CENTRES

Kvarner Tourist Board, N. Tesle 2, 51410 Opatija +385 51 272 988, www.kvarner.hr

Tourist Information Centre Rijeka, Korzo 14, 51000 Rijeka +385 51 335 882, www.visitrijeka.eu

Tourist Office of Vinodol District, Bribir 1, 51253 Bribir +385 51 248 730, www.tz-vinodol.hr

Senj Tourist Board, Stara cesta 2, 53270 Senj +385 53 881 068, www.visitsenj.com

Otočac Tourist Board, Ulica kralja Zvonimira 17, 53220 Otočac +385 53 771 603. www.tz-otocac.hr

Gospić Tourist Board/Information Centre, Bana I. Karlovića 1, 53000 Gospić +385 53 560 752, www.visitgospic.com

Lika-Senj County Turist Board, Budačka 12, 53000 Gospić +385 53 574 687, www.visit-lika.com

Obrovac Tourist Board, Ante Stračevića 34, 23450 Obrovac +385 23 689 870, www.tz-obrovac.hr

Nin Tourist Board, Trg braće Radića 3, 23232 Nin +385 23 265 247, www.nin.hr

Zadar Tourist Board/Information Centre, Jurja Barakovića 5a, 23000 Zadar +385 23 316 166, www.zadar.travel

Zadar County Tourist Board, Jurja Barakovića 5, 23000 Zadar +385 23 315 316, www.zadar.hr

# INFO

In Croatia you can also enjoy alternative island routes and discover islands of Cres, Krk, Rab, Pag and Korčula. More information at www.eurovelo8.hr

# SIGHTS AND ATTRACTIONS

Photo: Ivan Šardi/CNTB KRALJEVICA, CR<u>OATIA</u>

#### Cave Park Grabovača in Perušić

The park includes 6 caves and 1 pit, and the most attractive one is 240 m long Samograd Cave consisting of four halls.

#### Nikola Tesla Memorial Center in Smiljan village

The museum, housed in his birthplace, and the theme park preserve the memories of Tesla's scientific path presenting over 900 of his inventions.

#### Cerovac Caves

Cerovac Caves feature a total of 4 km of explored channels and are the biggest and among most significant speleological structures in Croatia.

Zrmanja River Canyon One of the most impressive river canyons in Croatia that served as a filming location for Winnetou movies in 1960s.

Nin Saltworks and Salt Museum Learn about the long history of salt cropping in Nin and taste the highly appreciated salt flower.

Church of the Holy Cross in Nin Unchanged since the 9th century, the church has been called the smallest cathedral in the world.

Telašćica Nature Park, Island of Dugi otok Stunning Telašćica bay is famous for its imposing, steep cliffs, some of which are 161 m high. The bay is approachable by land and partly by road, but for the most part via hiking trails

Sea Organ and Greeting to the Sun in Zadar The unique installation built in the underwater part of the city quay creating the unique 'sea music' and 300 multi-layered glass plates with solar modules producing impressive show of light at night.

# Museum of Ancient Glass in Zadar

One of the city's newest attractions, the museum has an exquisite collection of Roman period glassware.

#### The Gold and Silver of Zadar

Extraordinary exhibition of religious art in the Benedictine Convent of St. Mary in Zadar that has been permanent since 1976.

#### St. Donatus Church in Zadar

The landmark of the city dating from the early Middle Age, famous for its unusual cylindrical shape.



KRASNO POLJE, CROA





# **EXCURSION**

# **Plitvice Lakes National Park**

Plitvice Lakes is Croatia's best-known and the oldest national park, and has been on the UNESCO List of World Heritage Sites since 1979. The main attractions of this park, unique in the world, are the 16 lakes joined by waterfalls created by the sedimentation of travertine, a special type of limestone. Through a network of paths, visitors can get around and access the numerous waterfalls and the rocky lake shores easily.

More information on www.parkovihrvatske.hr/national-park-plitvice-lakes

# **BIKE SERVICE**

**Giro Bike**, Franje Račkog 42, 51000 Rijeka +385 51 332 649

Experience bike & ski shop, Kastavska cesta 23, 51211 Matulji +385 51 277 094

**Vulkanizer Nin**, Put Grgura Ninskog 46, 23232 Nin +385 95 776 8834

Auto Hrvatska Zadar, Bana Josipa Jelačića 1c, 23000 Zadar +385 23 305 069 **Bianchi Zadar**, Obala kneza Branimira 2H, 23000 Zadar +385 23 241 243

**E-bike Zadar**, Oko vrulja 12, 23000 Zadar +385 91 569 0969

**Rog Joma**, Obala kneza Branimira 6c, 23000 Zadar +385 23 313 288

Calimero Sport, II Zasjedanje ZAV-NOHA 1, 23000 Zadar +385 23 311 010

ŽDRELAC BRIDGE, CROATIA



ŠIBENIK, CROATIA

# From **Zadar** to **Dubrovnik**

This stage follows the coastline from Zadar via Šibenik and Split to Dubrovnik. It abounds with UNESCO World Heritage Sites. Besides the famous Dubrovnik Old Town, on the list there are defence system of Zadar, the fortress of St Nicholas and St James Cathedral in Šibenik, historical core of Trogir, the historical complex with Diocletian's Palace in Split and *stećci* - monumental medieval tombstones spread in Split and Dubrovnik Region.

Zadar is the 3,000-year-old city with remarkable historical monuments and unique contemporary attractions such as the Sea Organ and the Greeting to the Sun. Besides for two UNESCO sites, Šibenik is also known for its four fortresses and fantastic viewpoints by the sea. The impressive Diocletian's Palace in Split is one of the best-preserved monuments of the Roman architecture in the world. In Makarska Riviera one can enjoy stunning scenery of Biokovo Mountain and Pelješac peninsula offers a unique ride through breathtaking vineyards and medieval town of Ston. Finally, the glorious walls and fortresses of Dubrovnik offer a magnificent view of the Elaphite Archipelago.

# INFO

Visit the national Croatian website for EuroVelo 8 at **www.eurovelo8.hr** for more information about the stages that pass through the country

# TROGIR – MAKARSKA SECTION 2 - 114 km

FROM 4,683-4,797 KM

Trogir – Split – Omiš – Makarska



# ZADAR – TROGIR SECTION 1 - 155 km

FROM 4,528-4,683 KM

Zadar – Ugljan – Pašman – Biograd – Šibenik – Trogir



ROVAC, CROATIA



# MAKARSKA – DUBROVNIK SECTION 3 - 182 km

FROM 4,797-4,979 KM

Makarska – Ploče – Trpanj – Ston – Dubrovnik

# **09** CROATIA

OMIŠ, CROATIA

Šardi/CNTF

# **BIKE SERVICE**

**Bicikle Fržop** Mićin Stanka 9, 22211 Vodice +385 22 443 685

**Top Sport bike shop** Srima 1/58, 22211 Vodice +385 98 726 717

AM Adria L.A. Kabalera 53, 22211 Vodice +385 22 442 828

Iljadica-Rapo Ivana Meštrovića 13, 22000 Šibenil +385 22 213 159

Milković bike servis Istarska ulica 78, 22000 Šiber +385 22 216 296



Ziačić

Bi - Bi

Moto Bean

Extreme bicikla shop

# **EXCURSIONS**

# Vrana Lake Nature Park

The park consists of the biggest freshwater lake in Croatia and its surrounding area. Located next to the sea, the lake is home to exceptional number of bird species, to wild ducks and egrets in particular, which makes this park a paradise for the bird watchers.

# **Biokovo Nature Park**

Biokovo mountain is by far the greatest sight of the Central Dalmatian coastline, and the only nature park in that area. Apart from fresh air and unspoilt nature, Biokovo has beautiful mountaineering and hiking trails and climbing spots, as well as pleasant resting places like the botanical garden in Kotišina village.

More information on www.parkovihrvatske.hr

Biciklistički centar Peloton Denik Ulica Zrinsko Frankopanska 5 21000 Split 1995 41 290 877

# Bike centre Podgora

Ruđera Boškovića 20, 213 Podgora +385 21 625 244

Neretva Bike Kneza Branimira 22, 20350 ković +385 91 568 7713

Narona Bike Put Vida 19, 20350 Me +385 99 825 6646



# SIGHTS AND ATTRACTIONS

Benedictine Monastery Ćokovac in Tkon The last male Benedictine monastery in Croatia situated on top of Ćokovac hill (95 m).

Faust Vrančić Memorial Centre, Island of Prvić Easily reached from Vodice by boat, the centre is dedicated to the world-famous Croatian inventor known for Homo Volans - the flying man.

#### The Cathedral of St. James in Šibenik

Built entirely of stone, the UNESCO listed cathedral is famous for its frieze decorated with 71 sculptured faces of men, women and children.

#### St. Nicholas Fortress in Šibenik

Triangle shaped fortress, situated at the entrance to St. Anthony Channel, was built in the 16th century to protect the city from the Turkish attacks from the sea.

#### Museum of Wooden Shipbuilding in Betina

The museum gives insight into the long tradition of small wooden shipbuilding in Betina paying tribute to the generations of local shipbuilders.

#### Historic City of Trogir

UNESCO site with beautiful Romanesque churches and outstanding Renaissance and Baroque buildings from the Venetian period.

Meštrović Gallery in Split

Learn about the famous Croatian sculptor Ivan



# TOURIST INFORMATION CENTRES

Preko Tourist Board Magazin br. 8, 23273 Preko +385 23 286 108 www.tz.preko.hr

Tkon Tourist Board Mulina 6, 23212 Tkon +385 23 25 213 www.tzo-tkon.hr

#### Biograd na Moru Tourist

Board Solina 4, 23210 Biograd na Moru +385 23 383 123 www.tzg-biograd.hr

Šibenik-Knin County Tourist Board Fra Nikole Ružića bb, 22000 Šibenik +385 22 219 072 www.dalmatiasibenik.hr

#### Makarska Tourist Board Obala kralia Tomislava 16.

www.makarska-info.hr

**Trogir Tourist Board** 

+385 21 885 628

www.visittrogir.hr

Kaštela Tourist Board

www.kastela-info.hr

Peristil bb, 21000 Split

+385 21 345 606

www.visitsplit.com

Omiš Tourist Board/

Information Centre

Fošal 1a, 21310 Omiš

+385 21 861 350

www.visitomis.hr

21300 Makarska

+385 21 612 002

20340 Ploče

Centre

Split Tourist Information

Dvorac Viturri - Lušiško Brce 5. 21215 Kaštel Lukšić

Trg Ivana Pavla II/1, 21220

Tourist Information Centre Šibenik Obala dr. F. Tuđmana 5, 22000 Šibenik +385 22 212 075 www.sibenik-tourism.hr

**Ploče Tourist Board** Trg Kralja Tomislava 17,

www.visitploce.com

Ston Tourist Board

+385 20 754 452

www.ston.hr

Pelješki put 1 20230 Ston

Vodice Tourist Board/ Information Centre Obala Vladimira Nazora bb, 22211 Vodice +385 22 443 888 www.vodice.hr \_\_\_\_\_

Split-Dalmatia County Tourist Board Prilaz braće Kaliterna 10/I, 21000 Split +385 21 490 032 www.dalmatia.hr

Dubrovnik Tourist Board/ Information Centre Brsalje 5 & Obala I. Pavla II 1, 20000 Dubrovnik +385 20 20 312 011 www.tzdubrovnik.hr

# Mul +38 ww

Board Solina 4, Moru +385 23 www.tzc

Meštrović and visit his gorgeous home residence nowadays a gallery dedicated to his art.

# Diocletian's Palace in Split

UNESCO site, one of the best-preserved monuments of the Roman architecture in the world, nowadays is part of vibrant city of Split.

## Mirabela Fortress in Omiš

Dating from the 13th century, Mirabela Fortress is a reminder of the glorious pirate history of Omiš.

## The Malacological Museum in Makarska

Housed in the Franciscan Monastery, the museum has a collection of around 3,000 shells from all over the world.

# The Walls of Ston

Impressive fortification complex dating from the 14th century, originally around 5.5 km long.

#### Arboretum Trsteno

Located in the seaside village of Trsteno near Dubrovnik, arboretum features numerous exotic plants and stunning views of Dubrovnik Archipelago.

#### Dubrovnik Old Town and City Walls

The world-famous UNESCO listed late-medieval core surrounded by spectacular 1,940 m long city walls.

# Franciscan Pharmacy in Dubrovnik

The third oldest pharmacy in Europe that has been active since 1317, located in the Franciscan Monastery complex.

EUROVELO 8 | FROM ZADAR TO DUBROVNIK 65

# **10** CROATIA - MONTENEGRO - ALBANIA



# Durrës, via Kotor

From **Dubrovnik** to

Montenegro's majestic Bay of Kotor. From here, EuroVelo 8 heads inland to Cetinje. It is then a relatively short journey to the border with Albania.

South of Dubrovnik the route takes you to attractive Župa Dubrovačka Riviera and the picturesque Konavle plain situated below Sniježnica mountain (1.234 m). At the intersection of the roads in Zvekovica, the route from the coastal part of the town of Cavtat continues through the peaceful, rural area of Konavle. Vivid villages with vineyards, fertile fields, olive groves, fig trees and churches are surrounded by elegant cypresses and several sites of UNESCO listed stećci - medieval tombstones. From the watermills on the River Ljuta and the village of Gruda the route continues along the D516 road through the villages of Pločice, Đurinići and Vitaljina to

the border crossing with Montenegro. EuroVelo 8 route through Montenegro provides very attractive and diverse sections with a relatively comfortable ride.

The route from Vitaljina-Kobila to Sukobin starts along the attractive ambient of the Bay of Boka Kotorska. A mountain area that follows, via Trojica and Njeguši to Cetinje, is more demanding for riding. This part of the route is also highly attractive providing an extraordinary view, from old Austro-Hungarian road, overlooking the Bay of Boka Kotorska and surrounding area, and further to a mountain range and national park Lovćen. Discover **8 UNESCO World Heritage Sites** along the Croatian part of the route. You can visit **www.croatia.hr** for more information.

The following section, passing through authentic Rijeka Crnojevića and Virpazar, also along old roads with low traffic level, offers a new type of activity – riding around Skadar Lake. From here, you can go off the route to visit Montenegro's capital and largest city, Podgorica.

It is then a relatively short journey to the border with Albania. Just under 100 km to the south of Shkodër lies Albania's capital city, Tirana. The city is famous for its kaleidoscopic streetscapes. To reach the coastal city of Durrës, you will have to retrace your steps a little bit but it is worth it to visit this ancient port.



# SHKODËR – DURRËS SECTION 3 - 160 km

FROM 5,261-5,421 KM

Shkodër - Tiranë - Durrës



ONAVLE, CROATIA

# DUBROVNIK – KOTOR SECTION 1 - 104 km

FROM 4,979-5,083 KM

Dubrovnik – Konavle – Herceg Novi – Kotor

# KOTOR – SHKODËR SECTION 2 - 178 km

FROM 5,083-5,261 KM

Kotor – Cetinje – Rijecki Grad – Sukobin – Shkodër



# **10** CROATIA - MONTENEGRO - ALBANIA

# SIGHTS AND ATTRACTIONS

#### Mount Srđ in Dubrovnik

The 413 m high mount rising north from Dubrovnik with the monumental Fort Imperial built during Napoleon's occupation in 1810.

#### Mills on Ljuta River in Konavle

The mills located in the protected natural landscape of the river Ljuta, nowdays are one of the most popular excursion spots in the area.

#### Vlaho Bukovac House in Cavtat

The birth house of one of the most famous Croatian painters and the forefather of the Croatian modern painting, featuring an exhibition space.

#### The County Museum of Konavle in Čilipi

Dedicated to Konavle heritage, museum collection has about 500 items such as folk costumes, embroidery, jewellery and musical instruments.

#### Sokol Grad Fortress in Konavle

The largest fortress from the times of the Dubrovnik Republic, located in the village of Dunave on a 25 m high cliff.

#### Stećci - mediaeval tombstones in Konavle

Over 100 UNESCO listed tombstones, mostly carved out of limestone, can be found at St. Barbara, Dubravka site, just one hour drive south from Dubrovnik.

#### Lokrum Island

Only ten-minute boat ride from Dubrovnik, the green and lush island of Lokrum is the perfect choice for a day escape. Island is a nature reserve as well as special forest vegetation reserve.




WILDLIFE, ALBANIA



DUBROVNIK, CROATIA





#### Mljet National Park, Island of Mljet

Reachable by boat from Dubrovnik and Cavtat, Mljet National Park is ideal for a whole day excursion. This green oasis full of lush Mediterranean vegetation, includes two deep bays which, due to their extremely narrow links with the sea, are regarded as and indeed named the *Great Lake* and the *Small Lake*.

#### Lake Skadar

The largest lake in the Balkans. It has an average depth of 5m and it is a true oasis for all nature lovers.

#### Rijeka Crnojevica

One beautiful small historical place, in Central part of

# TOURIST INFORMATION CENTRES

Dubrovnik – Neretva County Tourist Board Šipčine 2, 20000 Dubrovnik +385 (0) 20 324 999 www.visitdubrovnik.hr

Župa Dubrovačka Tourist Board Šetalište dr. Franje Tuđmana 7, 20207 Mlini +385 20 486 254

www.dubrovnik-riviera.hr Konavle Tourist Board

Zidine 6, 20210 Cavtat +385 20 479 025 www.visit.cavtat-konavle.com Local tourism organisation of Tivat Palih boraca 19, 85320 Tivat +382 32 671 324 www.tivat.travel

Local tourism organisation of Kotor Stari grad 328, Kotor +382 32 322 886

North of Albania Travel Rruga Kolë Idromeno 145, Shkodër +355 67 392 2119 www.albaniahostel.com

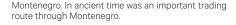
Zyra e Informacionit Turistik Rruga Ded Gjo Luli, Tiranë +355 04 222 3313 www.tirana.al

# **EXCURSION**

# The Bay of Boka Kotorska, Montenegro

The bay is naturally divided into four smaller parts -Herceg Novi bay, Risan bay, Kotor bay and Tivat bay. The small towns, as treasuries of history, art and beauty, are strung like pearls along its coastline.

More information on www.eurovelo.com



#### National Park Lovcen

CROATIA

National Park Lovcen is located in rocky region of Dinara Alps. Slopes of Mountain Lovcen steeply, rise from coastal region of Budva and west part of Cetinje.

#### Old Town in Kotor

The old town – that is the most famous part of Kotor, where the Kotor history, culture, and tradition are being preserved. The largest and the most impressive are, by all means, city bulwarks which surround the town. The beginning of their construction started in the IX century, in order for them to be added onto and arranged for the next 10 centuries. Kotor is at the UNESCO list of protected cultural heritage sites.

# **BIKE SERVICE**

Marko Bike Workshop Škaljari, Kotor +382 67 607 818

Biciklo servis-Nino Vrela 6, Podgorica +382 69 777 911 Biciklist Bujari Repair & Rent a Bike Rruga Osja i Falltores, Shkodër +355 67 257 6671

**Bike Store Albania** Rruga Reshit Petrela 10, Tiranë +355 67 210 8834 Pashaj & Sons Bike Pallati Nr.162, 88, Rruga Qemal Stafa, Tiranë +355 67 491 1754

A naturally formed water spring in the Delvinë District of

a stunning, more than 50 m deep pool. However, it is still

The city is located in the southern shore of Lake Skadar,

the largest lake in the Balkan Peninsula, with a breathtaking

unclear what the actual depth of the karst hole is!

backdrop provided by the Albanian Alps.

Albania. The clear blue water of the river bubbles up from

Gear Bike Albania Shëtitorja Lasgush Poradeci, Tiranë

Blue Eye in Albania

City of Shkodër

# From **Durrës** to **Igoumenitsa**

The Albanian coast combines fresh mountain air and warm sea breezes. The climatic diversity of the country is matched by its biological diversity. After crossing Albania, EuroVelo 8 touches the land of Gods for the very first time.

The northernmost point of this stage is Durrës, a busy port containing the largest amphitheatre in the Balkans. Heading south, you will encounter the remains of the ancient Illyrian city of Apollonia, the chain of Ceramonian Mountains and the white sandy beaches of Saranda. Just offshore lies Corfu and its old town included in the UNESCO World Heritage list. Near Saranda you can visit two other UNESCO sites: the ancient city of Gjirokastra, dominated by an impressive castle, and the ruins of Butrint (Buthrotum), an ancient Greek and Roman city.

On the way to Greece, you will cross Vlorë, one of the most important economic and cultural cities in Albania. Founded 26 centuries ago, it is famous for the landscapes along its coast. You will then quickly reach Igoumenitsa in Greece, with its pretty waterfront promenade.

# SIGHTS AND ATTRACTIONS

#### City of Durrës

One of the oldest cities in Albania, flooded three times during its history. The current city is built on the ruins of two previous ones. It is the largest port of Albania and has the longest shoreline.

#### Divjakë-Karavasta National Park

Spanning a territory of 222 square km, the park has been identified has gained international importance for its great availability of bird and plant species. The park has great biodiversity and features wetlands, forests and salt marshes that make it a perfect attraction for wildlife enthuasists.

## City of Fier

Located in the center of Albania, this industrial city is renowed for its rich ancient Greek heritage. Cyclists should visit the attractions such as the Monument of Agonothetes, House with Mosaics and the Ardenica Monastery.



# DURRËS – VLORË SECTION 1 - 152 km

# FROM 5,421-5,573 KM


Durrës – Sterberg – Fier – Vlorë



# VLORË - IGOUMENITSA SECTION 2 - 187 km

# FROM 5,573-5,760 KM

Vlorë – Orikum – Himarë – Sarandë – Konispol – Sagiada – Igoumenitsa





# **BIKE SERVICE**

**Bike Repair Shop** Rruga Glaukia Durres, 2001 Durrës

Vlora Rent Bikes Rruga Çamëria/SH8, Vlorë +355 69 996 0707

#### **Tires Service Bike Sulo** Rruga Onhezmi, 9700 Sarandë +355 69 525 3714

City of Vlorë

One of the economic hubs of Albania, the city is

of seafood and other delicacies on offer.

home to Albania's second largest port. You will find

several ancient Greek heritage locations such as the Independence Monument, Muradie Mosque, and the

ancient Kanine Castle. Due to its port, there are plenty

Vazoukis George Kyprou str. 53 Igoumenitsa +30 266 540 0427

# TOURIST INFORMATION CENTRES

**Durrësinfo** Rruga Taulantia, Durrës

Info Point Vlorë Rruga Çamëria/SH8, Vlorë +355 69 634 7498

Zyra e Informacionit Turistik Shëtitorja Naim Frashëri, Sarandë +355 852 2424 www.sarandaweb.net

Igoumenitsa Tourism Office Customs office, 46100 Igoumenitsa +30 266 502 2227 www.visitgreece.gr/en

#### Mount Çika

Standing at about 2044 m above sea level, it is the highest peak of the Ceraunian Mountains. The mount is also part of the Llogara National Park, which is noted for its rich biodiversity and vegetation.

#### City of Sarandë

A city in southern Albania, after the Albanian Riviera, known for its unforgettable beaches and colorful spring blooms.

## Sagiada

This fishing village is the westernmost point of mainland Greece and stretches between the Ionian Sea to the west and mountains on the Albanian border to the north. Don't forget to visit the spectacular Sagiada Marina by the beachfront!

#### **River Thyamis Delta**

Renowned for its flora and migrating birds, the river flows into Ionian Sea 4 km south of Sagiada.

# **EXCURSION**

# Karaburun-Sazan National Marine Park

The only marine park in the country encompasses the surrounding coastal area of Karaburun Peninsula and Sazan Island. From mountain drops to the sea, ruins of ancient ships, secluded beaches, caves to spectacular coral reefs, this park is worth a sail or dive.

More information on www.eurovelo.com







KSAMIL, ALBANIA

# From **Igoumenitsa** to **Patras**



# INFO

You can find cycle friendly accomodation at the Vounaki Hotel & Marina, Paleros, 30012, +30 264 304 1190, www.vounakihotelmarina.gr

The stretch of the coast between Igoumenitsa and Preveza is dotted by inviting beaches and coves. Before crossing the Gulf of Corinth to reach Patras, stop off at Messolonghi where English poet Lord Byron was killed fighting for the liberation of Greece. He both literally and poetically left his heart in this small town it is entombed in a cenotaph there.

From Preveza, EuroVelo 8 traces the coast of the Ambracian Gulf, which offers lots for nature lovers, particularly in the form of the Amvrakikos Wetlands National Park. There are two tempting detours in the form of the beautiful islands of the Ionian Sea (including Ithaca and Cephalonia) and Lake Trichonida further inland – the largest natural lake in Greece which is surrounded forests.

In Western Greece, the bicycle axis crosses Aitoloakarnania, starting from Sykoula and cycling to Amfilochia, nestled in the bay of the southern Amvrakikos gulf. From there, we ride to Vonitsa, heading to Mytikas, along the Ionian Sea. At the same time on our way with the lacy coasts of Xiromerou we reach the picturesque Astakos overlooking the beautiful islands of the Ionian Sea and continue for the small "Venice" of Greece, Aitoliko.

From Messolonghi we pass through the long cabled bridge of Rio-Antirio heading east to the capital of Aegiali, Aegio. The city is built amphitheatrically with a magnificent view of the Corinthian bay and we continue towards Akrata with its clean, pebbled beach and crystal clear waters. The cycling route ends at the eastern end of Achaia, Egira.



# **IGOUMENITSA – ARTA** SECTION 1 - 112 km

FROM 5,760-5,872 KM

Igoumenitsa – Ammoudia – Vrachos – Kanali – Arta

ASTAKOS – PATRAS SECTION 3 - 92 km

FROM 6,018-6,109 KM

Astakos – Aitoliko – Messolonghi – Antirrio – Patras

ARTA – ASTAKOS SECTION 2 - 146 km

# FROM 5,872-6,018 KM

Arta – Amfilochia – Vonitsa – Mytikas – Astakos





# **EXCURSION**

# Natura 2000 protected area, including Lake Vulkaria

The area hosts various endangered species such as the eastern imperial eagle (Aquila heliacal) and the largest Grifon vulture (Gyps fulvus) population in the southwestern Balkans. The sequence of isolated and inaccessible limestone mountains with a well-preserved natural and cultural landscape, where traditional livestock farming is still predominant, is characteristic of this area.

More information on www.ec.europa.eu/ environment/nature/natura2000/

Houtas Konstantinos

Escape Bikes and Apparel

MOTOCICLO

Zohios Sotiris

Solou Maria

Vazoukis George Kyprou str. 53 Igoumenitsa +30 266 540 0427

**Ideal bikes – Hara Efstratiadi** 1st km between Arta to Kostakioi +30 268 107 3292

Velocity Bikes Kosta Varnali str., Agrinio +30 264 102 4628

ESCAPE Bike Geor. Alexandropoulou, Messolongh +30 694 800 5537

PEDAL SYSTEM Ethinikis Antistaseos 14, MessolongH +30 694 590 5999 EECE





# SIGHTS AND ATTRACTIONS

#### Margari's Art Gallery in Amfilochia

The Margaris Foundation is the joint effort of a team of young artists, designers and editors to continue and strengthen the dream of collector Odysseas Margaris.

#### Koukoumitsa's Island in Vonitsa

It is a beautiful island situated on the bay in front of the city. There is a bridge which connects it with Vonitsa. Many visitors go to light a candle in the chapel of the church of Saint Nekarios.

### Venetia Castle of Vonitsa

In Vonitsa, the imposing castle is situated on a hill lined by the calm waters of the Amvrakikos Gulf. It was built around 1070 by the Venetians, who received from Byzantium the privilege of building the fortress and exploiting the harbor.

## Katopodeio Folkloric Museum of Paleros

This folkloric museum presents the way of life of the past through the depiction of the spaces of a house, the variety of daily tools such as cookware or agricultural tools. The Museum's premises also feature old shops such as a barber shop, a shoe repair shop and grocery store.

Vasos Katraki's Museum, Centre of Engraving Art The Museum is located on the eastern side of Aitolikos. It is

# **BIKE SERVICE**

To podilato Papaflessa 4 & Evmilou, Patr +30 261 032 1637

Ideal bikes- Maniatopoulos Agios Vasileios, Patras +30 261 099 3045

Mitropoulos Anastasios Athinon 58, Patras +30 261 042 5408

Bike center- Bakopoulos Germanou 133, Patras +30 261 022 2021

**Stavropoulos** Anthias 189, Patras +30 261 033 7605



the only museum of purely engraving art in Greece and in Europe. It hosts over 500 works by the well-known engraver and painter Vaso Katraki. The basement of the building shaped in order to be used as an Art School.

#### Ancient Plevrona

On a hill northwest of Mesolongi city was once the walls of the Ancient Plevrona. The archaeological features a huge reservoir with stone and natural walls, part of the market, the ancient road and a magnificent ancient theater with panoramic views of the lagoon, west of Mesolonghi.

# Municipal Art Gallery, Mesolonghi Museum of History and Art

The Museum is housed in the Old Stone Town Hall, a two-storey neoclassical building of 1931. Its collection includes paintings and copies of scenes from the Exodus of Mesolongi, There are also exhibited objects and manuscripts of Lord Byron.

#### Museum of Kostis Palamas

It is a well-preserved stone two-storey mansion, built in 1708, which was the home of Greek poet Costis Palamas. The museum's collection includes photographs, personal items, and many exhibits about the life and work of the great poet.

#### Museum of Charilaos Trikoupis

The Trikoupi Museum is housed in a mansion building, near the Mesolongi lagoon, where the historian Spyridon Trikoupis was born and lived. In its halls there are reminders of the Trikoupis family, personal items and photos.

#### Dieksodos, Center of Dialogue and Art

It is a Historical Museum which is placed in the house of

# TOURIST INFORMATION CENTRES

Igoumenitsa Tourism Office Customs office, 46100 Igoumenitsa +30 266 502 2227 www.visitgreece.gr/en

Arta Tourism Office Kristalli Square, KTEL, 47100 Arta 26810 78551 www.visitgreece.gr/en

You can also find several info points at major locations of the stage including Kalidona, Astakos, Mitikas, Vonitsa, Antirrio, Mesolonghi and Aitoliko.

NATIONAL PARK OF

LAGOONS

Each info point displays the EuroVelo 8 map.

Thanasis Razis Kotsikas. It owns more than 6,000 records and heirlooms from the wider area of Messolonghi.

#### Ancient Calidona

It is one of the oldest cities of Aitoloakarnania, the most important city of Ancient Aetolia.

#### Ancient Theater of Makinia

The ancient theater of Makinia belongs to the wider archaeological site of the homonymous Aetolian city. The theater is located southeast of the acropolis and has a great view of the gulf of Patras and the bridge of Rio simple visit.

#### Antirrio's Castle

Known as the castle of Roumelis, today named Antirio's castle, hosts art gallery and maintenance workshops of Byzantine and Post Byzantine antiquities.

#### Rio-Antirrio Bridge

The world's longest multi-cabled bridge with a continuous and fully suspended deck of 2,252 meters. Its foundations are deep in the sea reaching up to 65 m.



# From **Patras** to **Athens**

# The stage starts (or finishes) in the busy port of Patras, famous for hosting one of Europe's largest and most colourful carnivals!

Every February, mammoth-sized satirical floats are carried around the city and extravagant balls and parades are held. Few Cities are so packed with ancient monuments they do not know what to do with them. Athens is lucky enough to have such a problem! To escape the city however, follow the southern shore of the Gulf of Corinth – a beautiful inlet that separates mainland Greece from the Peloponnesian Peninsula. Travelling from Athens, the first view that you will have of the Gulf will be from the popular seaside resort town of Loutraki, where you can taste some of the region's delicious sea food.

Heading west along the coast, there are a number of attractive towns and villages, many of which have origins dating back to the time of ancient Greece.





**CORINTH - ATHENS** SECTION 3 - 93 km

FROM 6,232-6,325 KM

Corinth – Loutraki – Megara – Salamina – Athens

SECTION 1 - 60 km

FROM 6,109-6,170 KM

PATRAS - AIGEIRA

Patras

Aigeira

Patras - Aigio - Aigeira

# AIGEIRA – CORINTH SECTION 2 - 62 km

Athens

FROM 6,170-6,232 KM

Aigeira - Xylokastro - Kiato - Corinth



# SIGHTS AND ATTRACTIONS

#### **City of Patras**

Located 8 km from Pio, this city is a commercial hub, busy port and a nodal point for trade and communication with Italy and the rest of Western Europe as well as the Ionian islands. Every year, in February, the city hosts one of Europe's largest carnivals (over 180 years old), the Patras Carnival.

#### City of Aigio

Located 35 km from Patras, Aigio, the capital of Aigialeia is a port town on the Gulf of Corinth. The city is built amphitheatrically in three levels with a magnificent view of the Corinthian bay. In the lower city, at the seaside, the old raisin warehouses made of stone have been converted into cafes, bars and taverns, while in the higher levels one can visit the historical center of Aigio.

#### City of Diakopto

Approximately 15 km to the east of Aigio is Diakopto, a small city near the Vouraikos river and at the lower end of the Vouraikos Gorge. The Diakofto-Kalavrita Railway, built in 1885, leads up to the town of Kalavrita, passing by the Mega Spilaio Monastery. Surrounded by the slopes of Mount Helmos, Lake Tsivlou gives you the opportunity to choose between walking, mountain biking and off-road rides along the trail surrounding the lake.

#### Loutraki

A seaside resort on the Gulf of Corinth, well known for its vast natural springs and its therapeutic spas.

#### City of Eleusis

One of the five sacred cities of Ancient Greece, together with Athens, Olympia, Delfi and Delos, known for the Eleusinian mysteries of goddess Demeter and daughter Persephone, attracting initiates from all over the ancient world. The procession to Eleusis through the Sacred Way (the oldest road in Greece) began at the Sacred Gate in the Kerameikos (the ancient Athenian cemetery), near the Athens Acropolis. Eleusis was named the European Capital of Culture for 2021. The archaeological site is certainly worth a visit before one takes the last part of the Eurovelo 8 route to Athens.

### City of Athens

Undoubtedly one of the most emblematic cities worldwide, where it's history unfolds around the sacred rock of the Acropolis, reflected upon monuments and artifacts dating back to antiquity, and expressed throughout architectural heritage of the 19th and 20th century. The best way to enjoy an Ancient Athenian panorama is to cycle around the historic centre's old neighbourhoods and its narrow alleys steeped in 6000 years of history.

# **BIKE SERVICE**

Ideal Bike Shop Ag. Andreou 157, 26222 Patras +30 261 027 4519

**CENTER BIKE** 12, Eleftheriou Venizelou, Kiato +30 274 202 2870

Bike point - Korinthos 3 Ionias Av, Korinthos +30 274 102 7996

Life Cycles Bike Work Shop Akriton 10, Athens +30 213 026 5613

FUNKyRiDe Dimitrakopoulou 1, Athens +30 211 710 9366

# **INFO**

Visit the national Greek website for EuroVelo 8 at **www.eurovelo.gr** for more information about this stage





# **EXCURSION**

# Loutraki, a seaside resort on the Gulf of Corinth

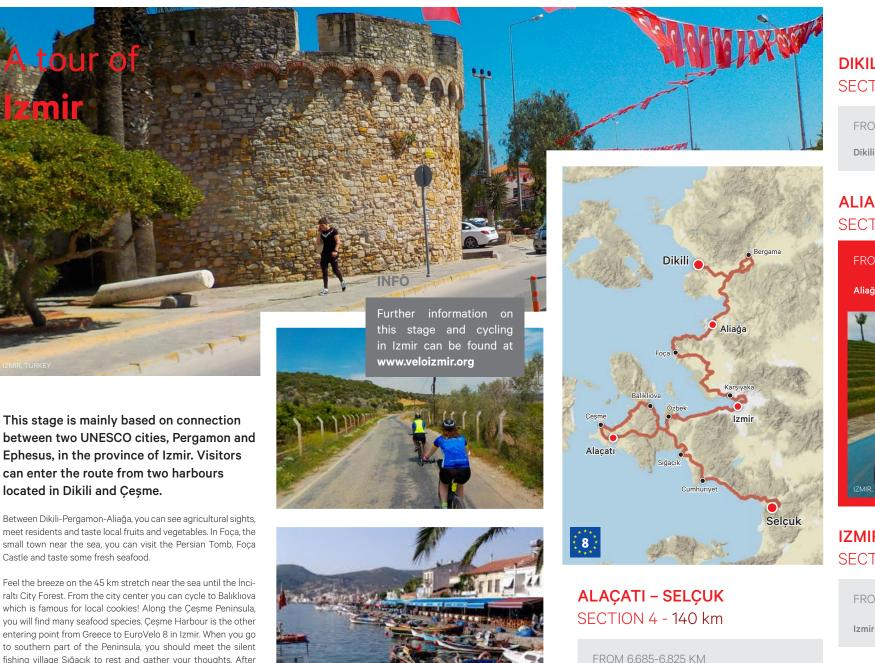
For the cyclists coming from Corinth, Loutraki can be reached via a submersible bridge installed at sea level at the end of the Corinth canal, by the harbour of Poseidonia. Loutraki town is bordered by the Gulf of Corinth in the west, while the mountain range of Geraneia dominates north and east. Cycling and/or walking by its long beach; or all the way through to the Heraion of Perachora, a sanctuary of the goddess Hera situated in a small cove of the Corinthian gulf at the end of the Perachora peninsula; passing by the picturesque Vouliagmeni lagoon, are a few short trips worth taking before leaving the town. Visitors to the Heraion of Perachora may enjoy a wonderful refreshing swim as the sea next to the archaeological site is both fresh and clear. The peaceful Vouliagmeni lagoon is also ideal for swimming while the fish restaurants located on the lake will treat you to a feast. Loutraki is also well known for its Casino (Club Hotel Casino Loutraki), one of the biggest in Europe.

Attica Tourism Directorate 7, Tsoha Street, 11521 Athens +30 210 870 7662 www.visitgreece.gr/en





81



Alaçatı - Sığaçık - Cumhuriyet - Selçuk

# DIKILI – ALIAĞA SECTION 1 - 111 km

FROM 6.325-6.436 KM

Dikili – Bergama – Aliağa

# ALIAĞA – IZMIR SECTION 2 - 120 km

FROM 6,436-6,556 KM

Aliağa – Foça – Karşıyaka – Izmir



# **IZMIR - ALACATI** SECTION 3 - 129 km

FROM 6,556-6,685 KM

Izmir - Özbek - Balıklıova - Çeşme - Alaçatı

Feel the breeze on the 45 km stretch near the sea until the inciraltı City Forest. From the city center you can cycle to Balıklıova which is famous for local cookies! Along the Çeşme Peninsula,

you will find many seafood species. Cesme Harbour is the other entering point from Greece to EuroVelo 8 in Izmir. When you go to southern part of the Peninsula, you should meet the silent fishing village Sığacık to rest and gather your thoughts. After Sığacık, on the sloping road to Ephesus, there are so many vista points to watch endless Mediterrenean Sea.





# **BIKE SERVICE**

Hermes Bicycle-Cafe Yalı Mh. Mithatpasa Ave. No 557, 35550 Güzelbahce

Seda Bicycle Shop Tuna Mh. Dr. Tibet Kızılcan St. No 16. 35600 +90 232 369 49 79

Parkur Bicycle Shop Tuna Mh. Cemal Gürsel Konak Mh. Mustafa Kemal Sahil Blv. 295/B. +90 232 441 35 62

> Doruk Bicycle Shop Mustafa Kemal Sahil Blv. 415-415/A, 35290 Konak +90 232 232 06 00



İzmir Bicycle Shop

Ave., No 90, 35600

+90 232 369 42 42

İkiteker Bicycle Shop

Alsancak Mh. No 381

+90 232 422 14 21

# **EXCURSION**

# **Pergamon-Ephesus Ancient** Cities

The acropolis of Pergamon was the capital of the Hellenistic Attalid dynasty, a major centre of learning in the ancient world. Monumental temples, theatres, stoa or porticoes, gymnasium, altar and library were set into the sloping terrain surrounded by an extensive city wall. Located within what was once the estuary of the River Kaystros, Ephesus comprises successive Hellenistic and Roman settlements founded on new locations, which followed the coastline as it retreated westward. The Ancient City of Ephesus is an outstanding example of a Roman port city, with sea channel and harbour basin.

More information on www.whc.unesco.org



# SIGHTS AND ATTRACTIONS

## City of Kyme

The most important af the Aeolian Confederacy cities is located south of Bergama. It was settled near the ancient Pythicos River and enjoyed extreme prosperity from its fertile agricultural lands and position on the sea.

## Bird Paradise

289 bird species live around an 8.000 hectare area in the Ciğli Camaltı Salt Marsh. Some of the observed bird species are Flamingos, Grey Herons, Silver Seagulls and Redshanks.

# City of Phokaia

Present-day Foca during the Ancient Age and Byzantine Empire. It is one of the 12 lon cities.

## Izmir Clock Tower

Historic clock tower located in the Konak district of İzmir. One of the meeting points of Izmirians. From there, you can walk through Kemeraltı (bazaar), go to Kızlarağası Hanı (inn) and also walk to Asansör (historical elevator).

## Inciralti City Forest

Popular area in Izmir where locals bike, exercise, stroll and picnic where the sea meets the forest.

#### Balıklıova Village

Situated at the southernmost point of the Karaburun Peninsula, Famous for its Turkish shortbread, there is a cooling wind at the village even in summer.



#### Cesme Castle and Museum

Built in 1508 by the Ottoman ruler Beyazit II. Recently renovated, visitors can climb up on either side of the castle to have a 360 degree panoramic view of Cesme.

#### **Teos Antique Site**

This city, which is located 5 km to Seferihisar, was one of the 12 Ionian cities. The first structure upon reaching Teos is the Dionysos Temple built by the famous architect of the Hellenistic era, Hermogenes. Other structures include the Antique Port, the Agora, Cistern and Antique roads to the southeast of the Theatre.

#### Sığacık Castle

Dates back to the Seljukian period. The local bazaar held on Sundays is a place where the farmers sell their fresh goods and the women their handmade goods.

#### House of Virgin Mary

Located on the top of the "Bulbul" mountain 9 km ahead of Ephesus, the shrine is the place where Mary may have spent her last days. Made of entirely of stones, it features the "Water of Marv", a source found at the exit of the church area where salt water, with curative properties, can be drunk by all.

# **TOURIST INFORMATION** CENTRES

İzmir Provincial Directorate of Culture and Tourism Akdeniz Mh. 1344 St. No 2. Pasaport +90 232 483 62 16

**Central Tourism Information Office** Akdeniz Mh. 1344 St. No 2, Pasaport +90 232 445 73 90

Adnan Menderes Airport Tourism Information Gazikent Mh. Gaziemir +90 232 274 22 14

Bergama Tourism Information Zafer Mh. Cumhurivet Ave. Government Office B Blok +90 232 631 28 51

Cesme Tourism Information Musalla Mh. 1016 St. No 4, Cesme +90 232 712 66 53

Selcuk Tourism Information Atatürk Mh. Sevgi St. No 3, Selcuk +90 232 892 69 45

Foca Tourism Information Atatürk Mh. Reha Midilli Ave. No 1. Foca +90 232 812 12 22

# 15 GREECE - CYPRUS





IONIAN COLUMNS, PAPHOS, CYPRU:

# A tour around **Cyprus**

INFO

For more information about cycling in Cyprus please visit the Visit Cyprus website at www.cyclingcyprus.info Exceptional climate, short distances and diverse landscape allow you to enjoy the island's crystal clear waters and sandy beaches, as well as beautiful mountains – all within a day. The island of Cyprus, an exciting blend of warm hospitality, breath taking scenery, mythology, rich archaeological inheritance of 11,000 years, and high-quality services, is waiting to be explored.

ASSOL, CYPRUS

SIGHTS AND ATTRACTIONS

It is built on the site of the ancient city-kingdoms of Cyprus,

making it one of the oldest continuously inhabited cities in Europe. In the winter months, thousands of flamingoes, wild

swans and other migrating birds make their annual stopover

UNESCO World Heritage Site that was the capital of Cyprus in antiguity. Numerous archaeological sites can be seen

from the centre of the modern town down to its picturesque harbour. It is out of the seas of Paphos that Aphrodite is said

The second largest city of the island. It boasts many

wine industry and a major tourist resort.

antiquities, Byzantine and Frankish monuments. Today

Limassol is the island's main port, the centre of the island's

City of Larnaca

City of Paphos

to have risen.

City of Limassol

at the nearby salt lake.

EuroVelo 8 in Cyprus is designed as a circular route going along the coastline from Agia Napa to Larnaka, Tochni village, Lemesos, Pafos, and up to Polis and from there to Kato Pyrgos. The route then takes you inland and passes through the Troodos mountains to reach Lefkosia, before returning to the waterfront areas of Ammochostos (Paralimni, Protaras and Agia Napa).



# LARNACA – POMOS SECTION 1 - 244 km

FROM 6,556-7,069 KM

Larnaca – Limassol – Paphos – Poli Crysochous – Pomos



# POMOS – LARNACA SECTION 2 - 394 km

FROM 7,069-7,463 KM

**Pomos** – Mylikouri – Gourri – Nicosia – Kellia – Ayia Napa – **Larnaca** 

86 EUROVELO 8 | A TOUR AROUND CYPRUS

# TOURIST INFORMATION CENTRES

Tourist Information Office Agia Napa Leoforos Krvou Nerou 12. Agia Napa +357 23 721 796 www.visitcvprus.com

**Tourist Information Office Paralimni** - Protaras Protara 14, Protaras, Paralimni 5296 +357 23 832 865 www.visitcyprus.com

Tourist Information Office Larnaka Plateia Vasileos Pavlou, Larnaka 6023 +357 24 654 322 www.visitcyprus.com

Tourist Information Office Germasogeia - Lemesos Georgiou A' 22, Potamos Germasogeias. Lemesos 4047 +357 25 323 211 www.visitcvprus.com

**Tourist Information Office Lemesos** (Limassol) Old Port, Syntagmatos Square, Lemesos 3603

+357 25 362 756 www.visitcyprus.com

**Tourist Information Office Kato Pafos** Poseidonos 63A, Kato Pafos 8042 +357 26 930 521 www.visitcyprus.com

Tourist Information Office Pafos Agoras 8, Pafos 8010 +357 26 932 841 www.visitcyprus.com

Tourist Information Office Polis Vasileos Stasioikou A' 2. Polis Chrvsochous 8820 +357 26 322 468 www.visitcvprus.com

Tourist Information Office Platres Platres Village, Lemesos 4820 +357 25 421 316 www.visitcyprus.com

Tourist Information Office Lefkosia -Laiki Geitonia Aristokyprou 11, Laiki Geitonia, Lefkosia +357 22 674 264 www.visitcyprus.com

SIGHTS AND ATTRACTIONS

Thalassa Municipal Museum in Agia Napa The museum aims to show the impact and the

A place of natural beauty and panoramic view. The park

currently features 250 sculptures by 215 international

significance of the sea upon the history of the island.

ship Kyrenia II as well as fossilised fish, shells etc are

Finikoudes (palm trees) promenade is Larnaka's most

popular coastal road and beach, and the heart of the

city's tourist life. It owes its name to the palm trees

The magnificent 9th century stone church of Agios Lazaros is one of the most remarkable examples of

Cypriot antiquities, a life-size exact replica of the ancient

Sculpture Park in Agia Napa

artists

exhibited

Finikoudes in Larnaka

planted along the way.

Saint Lazarus Church in Larnaka

Byzantine architecture in Cyprus.

# "Aliki" Salt Lake in Larnaka

One of the most important habitats in Europe for water fowl. Flamingos, wild ducks and other water or shore fowl find refuge there during their migratory iournevs in the winter.

#### Amathus Archaeological Site in Limassol

Remains of the ancient city-kingdom of Amathus and an important site of worship of the goddess Aphrodite-Astarte, dating from the Archaic period up to the Roman and Christian period.

#### Molos & Castle Square in Limassol

The sea front promenade, the Old Port area, the Limassol Marina and the Medieval Castle Square, all within walking distance, offer a wide variety of cafes and restaurants.

#### Kourion Archaeological Site in Limassol

One of the most impressive archaeological sites in Cyprus. The Greco-Roman theatre, originally built in the 2nd century B.C., is still used for selected cultural events

#### Petra tou Romiou in Paphos

A striking geological formation of large and tall rocks. According to greek mythology, Aphrodite, the goddess of love and beauty, was born there.

#### Kato Pafos in Paphos

Waterfront promenade with medieval castle as well as an UNESCO World Heritage Site with archaeological parks whose ancient mosaics are considered among the most beautiful in the world.

# **BIKE SERVICE**

**Bikin'Cyprus Adventures**, +357 24 332 112

Larnaca Pro-Cycle Hire,

**Zvpernbike**, +49 6093

+357 96 885 329

Bike Cyprus, +357 25 634

MOKAPOT Productions. +357 26 220 713 Archangellou Michael 20, Paphos 8500

Mountain Bike Cyprus & Vélo-Cyprus, +357 26 432 Andrea Neaphytou 11. Kouklia 8500



# **EXCURSION**

# **Bike and Wine!**

The rich wine history of Cyprus has been ongoing for over 6,000 years. Take any of the designed wine routes to experience Cypriot hospitality and be introduced to the world of Cyprus wine. Visit any of the 40+ modern wineries that presently operate on the island and taste their wines. Agrotourism establishments, tavernas and restaurants are also available to provide you with accommodation and unique dishes of the Cypriot kitchen. Go back in time by visiting restored traditional wine presses and museums that demonstrate the life, culture and traditions of rural Cyprus.

More information on www.visitcyprus.com



•	•••	•	•	•	• •	•	•••	•	•	•	• •	•	•	•	•	•••	•	•	•	•	•	•••	•	•	•	•	• •	•••	•	•	•••	•	•	•••	•	•	•	•	•••	•	•	•	• •	•
•	•••	•	•	-		•	•••	•	•	•	• •	• •	•	•	•	• •	•	•	•	•	•	•••	•	•	•	•	• •	•••	•	•	•••	•	•	•••	•	•	•	•	•••	•	•	•	• •	, .
•	•••	•	•	•		•	•••	•	•	•	• •		•	•	•	• •	•	•	•	•	•	•••	•	•	•	•	• •	•••	•	•	•••	•	•	•••	•	•	•	•	•••	•	•	•	• •	
•		•	•	•		•			•	•	• •		•	•	•	• •		•	•	•	•		•	•	•	•			•	•		•	•			•	•	•		•	•	•		
•	•••	•	•	•				•	•	•	• •		•	•	•	•••	•	•	•	•	•		•	•	•	•	• •	•••	•	•		•	•	•••	•	•	•	•		•	•	•		•
•				•					•	•	• •		•	•	•			•	•	•	•		•		•		• •			•			•		•		•	•		•	•	•		
•	•••	•	•	•		•		•	•	•	• •		•	•	•	•••		•	•	•	•	• •	•	•	•	•		•••	•	•	•••	•	•	•••		•	•	•		•	•	•		, .
•		•	•	•				•	•	•	• •		•	•	•		•	•	•	•	•		•		•		• •		•	•			•		•		•	•		•	•	•		
•		•	•	•				•	•	•	• •		•	•	•		•	•	•	•	•		•		•		• •		•	•			•		•		•	•		•	•	•		
•	•••		•	•				•	•	•	• •		•	•	•			•	•	•	•	• •	•	•	•	•		•••	•		•••	•	•	•••		•	•			•	•	•		, .
•		•	•	•					•	•	• •		•	•	•	•••	•	•	•	•	•				•	•			•	•			•		•		•	•		•	•	•		
•		•	•	•					•	•	• •		•	•	•	•••	•	•	•	•	•				•	•			•	•			•		•		•	•		•	•	•		
•		•	•	•					•	•	• •		•	•	•	•••	•	•	•	•	•				•	•			•	•			•		•		•	•		•	•	•		
	•••			•					•		• •		•	•						•	•												•			•	•			•	•			, .
	•••			•					•		• •		•	•						•	•												•			•	•			•	•			, .
•				•					•	•	• •		•	•	•			•	•	•	•		•	•	•	•				•		•	•				•			•	•	•		, .
				•							• •			•	•			•			•		•							•			•				•			•		•		, .
				•							• •			•	•			•			•		•							•			•				•			•		•		, .
				•							• •			•	•			•			•		•							•			•				•			•		•		, .
				•							• •			•	•			•	•		•		•							•			•				•			•		•		, .
				•							• •			•	•			•	•		•		•							•			•				•			•		•		, .
•				•					•	•	• •		•	•	•			•	•	•	•				•								•								•	•		
				•							• •			•	•			•			•																			•		•		, .
				•							• •			•	•			•			•												•							•		•	• •	, .
		•		•					•		• •			•	•			•	•		•				•													•		•		•	• •	, .
														•							•																						• •	

# LEGAL NOTICE

PUBLISHED BY European Cyclists' Federation (ECF)

#### EDITORIAL, CONCEPTION AND REALISATION\*

Florence Grégoire, ECF; Omer Malak, ECF; Ed Lancaster, ECF; Jésus Freire, ECF; Ernst Fahrenkrug, ECF; Goran Lepen, ECF; Adam Bodor, ECF and all of the project partners

## GRAPHICS

Omer Malak, ECF

#### PHOTOS COURTESY OF

Partners: Andalusian Government (Agency of Public Works), Andalusian Ministry of Development and Housing, Catalonia Region, Alpes Maritimes, Friuli Venezia Giulia Region, Province of Mantova, Regional Development Center of Koper, Croatian National Tourist Board, Cyprus Tourism Organisation, Western Greece Additional: UNDP Montenegro, Pixabay, Pexels, Unsplash

Working together within the framework of the MEDCYCLETOUR Project are 11 partners from Spain, France, Italy, Slovenia, Croatia, Cyprus, Greece and Belgium. They include touristic organisations as well as various authorities. The common aim is to market the Mediterranean Route throughout Europe in order to support the tourism service providers along the shores of the Mediterranean Sea.

The project is co-financed by the European Union by means of ERDF funding within the framework of the INTERREG V – B Mediterranean (MED) Cooperation Programme. www.medcycletour.interreg-med.eu The lead partner of the project is the Agency of Public Works of Andalusia. Press contact: Jésus Freire, Tel. +32 2 8808 604, j.freire@ecf.com

\* This brochure was inspired by the EuroVelo 15 - Rhine Cycle Route Service Handbook developed under the DEMARRAGE Project.



# Project co-financed by the European Regional Development Fund.

The content of this manual represents the views of the author only and is his/her sole responsibility. It cannot be considered to reflect the views of any body of the European Union. The European Commission does not accept any responsibility for use that may be made of the information it contains.





Mediterranean